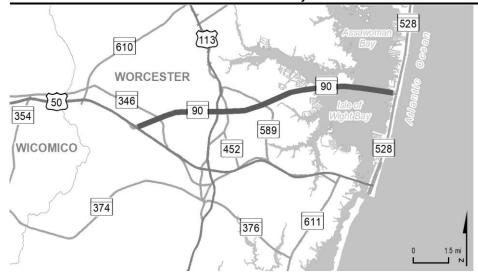




# **WORCESTER COUNTY**



PROJECT: MD 90, Ocean City Expressway

**<u>DESCRIPTION:</u>** Project to improve MD 90 operations from US 50 to MD 528, including Bridge No. 2302000 over the St. Martin River and Bridge No. 2302100 over Assawoman Bay.

<u>PURPOSE & NEED SUMMARY STATEMENT:</u> MD 90 is a high traffic volume arterial that serves as one of three routes into and out of Ocean City and, therefore, is a key evacuation route during storm events. This project would improve operations and increase network redundancy.

SM	ART GROWTH STATUS:	Project Not Loc	cation S	pecific		Not Subject to PFA Law
X	Project Inside PFA Project Outside PFA —— PFA Status Yet to Be Dete	ermined	X	Grandfat Exception Exception	n Will B	e Required ed

**STATUS:** Planning underway.

SIGNIFICANT CHANGE FROM FY 2022 - 27 CTP: The funding increase of \$15.0 million is due to the addition of project planning and preliminary design funding. Additional project funding enabled by IIJA increases.

POTENTIA	L FUNDING S	OURCE:			X SPECIAL	- X FEI	DERAL	GENERAL	OTHER		
PHASE	TOTAL  HASE ESTIMATED EXPENDED CURRENT BUDGET PROJECTED CASH REQUIREMENTS  COST THRU IN YEAR YEAR FOR PLANNING PURPOSES ONLY									SIX YEAR	BALANCE TO
	(\$000)	2022	2022	2023	2024	2025	2026	2027	2028	TOTAL	COMPLETE
Planning	5,850	475	475	675	1,700	2,000	1,000	0	0	5,375	0
Engineering	10,000	0	0	0	0	0	1,000	3,000	3,000	7,000	3,000
Right-of-way	0	0	0	0	0	0	0	0	0	0	0
Utilities	0	0	0	0	0	0	0	0	0	0	0
Construction	0	0	0	0	0	0	0	0	0	0	0
Total	15,850	475	475	675	1,700	2,000	2,000	3,000	3,000	12,375	3,000
Federal-Aid	14,308	449	449	629	1,530	1,800	1,800	2,700	2,700	11,159	2,700
Special	1,543	27	27	46	170	200	200	300	300	1,216	300
Othor	0	0	0	0	0	0	0	0	0	0	0

### Classification:

**STATE - Principal Arterial** 

FEDERAL - Freeway/Expressway

**STATE SYSTEM:** Primary

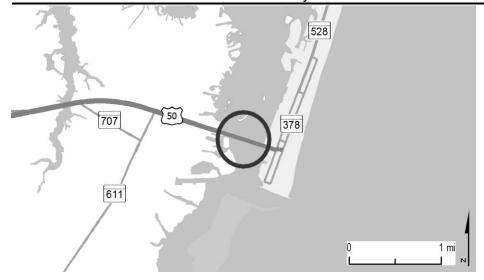
Estimated Annual Average Daily Traffic (vehicles per day)

**CURRENT** 24,700

(2022) 34,700 (Summer)

PROJECTED 29,900

(2042) 41,900 (Summer)



PROJECT: US 50, Ocean Gateway

**DESCRIPTION:** Study to replace Bridge No. 2300700 over the Sinepuxent Bay. The study will investigate options to eliminate/upgrade the drawspan structure.

PURPOSE & NEED SUMMARY STATEMENT: This high traffic volume arterial has experienced mechanical problems with the drawbridge during peak seasonal traffic. This project would improve the highway's safety and operations.

SMART GROWTH STATUS:	Project Not Locati	on Specific	Not Subject to PFA Law
Project Inside PFA Project Outside PFA PFA Status Yet to Be Dete	ermined	· ·	ithered on Will Be Required on Granted
STATUS: Planning complete.			

SIGNIFICANT CHANGE FROM FY 2022 - 27 CTP: None.

POTENTIA	L FUNDING S	OURCE:			X SPECIAL	- FEI	DERAL	GENERAL	OTHER		
	TOTAL										
PHASE	ESTIMATED	EXPENDED	EXPENDED	CURRENT	BUDGET	PRO	JECTED CAS	H REQUIREM	ENTS	SIX	BALANCE
	COST	THRU	IN	YEAR	YEAR	FOR	RPLANNING	PURPOSES C	NLY	YEAR	то
	(\$000)	2022	2022	2023	2024	2025	2026	2027	2028	TOTAL	COMPLETE
Planning	2,908	2,908	0	0	0	0	0	0	0	0	0
Engineering	0	0	0	0	0	0	0	0	0	0	0
Right-of-way	0	0	0	0	0	0	0	0	0	0	0
Utilities	0	0	0	0	0	0	0	0	0	0	0
Construction	0	0	0	0	0	0	0	0	0	0	0
Total	2,908	2,908	0	0	0	0	0	0	0	0	0
Federal-Aid	0	0	0	0	0	0	0	0	0	0	0
Special	2,908	2,908	0	0	0	0	0	0	0	0	0
Other	0	0	0	0	0	0	0	0	0	0	0

### Classification:

**STATE - Principal Arterial** 

**FEDERAL - Other Principal Arterial** 

**STATE SYSTEM:** Primary

Estimated Annual Average Daily Traffic (vehicles per day)

CURRENT

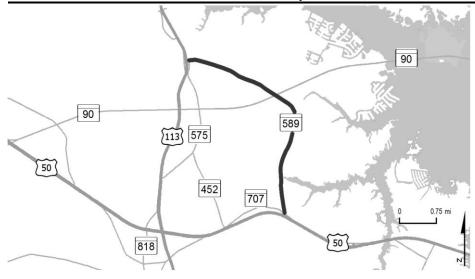
21,600

(2022)32,900 (Summer)

35,500 PROJECTED

(2042)58,600 (Summer)

STIP REFERENCE #WO4191 12/01/2022



PROJECT: MD 589, Racetrack Road

**DESCRIPTION:** Study for potential improvements to the existing MD 589 corridor from US 50 to US 113 (4.7 miles).

<u>PURPOSE & NEED SUMMARY STATEMENT:</u> This project will relieve traffic congestion and improve traffic safety along MD 589 and at the US 50 intersection.

SMART GROWTH STATUS:	Project Not Location S	Specific	Not Subject to PFA Law
Project Inside PFA Project Outside PFA PFA Status Yet to Be Dete	ermined	Grandfathere Exception W Exception Gr	ill Be Required

SIGNIFICANT CHANGE FROM FY 2022 - 27 CTP: None.

**STATUS:** Feasibility study complete.

POTENTIA	L FUNDING S	OURCE:			X SPECIAL	_ X FEI	DERAL	GENERAL	OTHER		
	TOTAL										
PHASE	ESTIMATED	EXPENDED	EXPENDED	CURRENT	BUDGET	PRO	JECTED CAS	H REQUIREM	ENTS	SIX	BALANCE
	COST	THRU	IN	YEAR	YEAR	FOF	RPLANNING	PURPOSES C	NLY	YEAR	то
	(\$000)	2022	2022	2023	2024	2025	2026	2027	2028	TOTAL	COMPLETE
Planning	1,417	1,417	0	0	0	0	0	0	0	0	0
Engineering	0	0	0	0	0	0	0	0	0	0	0
Right-of-way	0	0	0	0	0	0	0	0	0	0	0
Utilities	0	0	0	0	0	0	0	0	0	0	0
Construction	0	0	0	0	0	0	0	0	0	0	0
Total	1,417	1,417	0	0	0	0	0	0	0	0	0
Federal-Aid	246	246	0	0	0	0	0	0	0	0	0
Special	1,171	1,171	0	0	0	0	0	0	0	0	0
Other	0	0	0	0	0	0	0	0	0	0	0

### Classification:

**STATE - Minor Arterial FEDERAL - Minor Arterial** 

**STATE SYSTEM:** Secondary

Estimated Annual Average Daily Traffic (vehicles per day)

**CURRENT** 15,800

(2022) 19,700 (Summer)

PROJECTED 22,400

(2042) 29,000 (Summer)

STIP REFERENCE #WO3151 12/01/2022

## **MINOR PROJECTS PROGRAM**

(Dollars in Thousands)

STATE HIGHWAY ADMINISTRATION - Worcester County - LINE 4

PROJECT ID	ROUTE NUMBER	PROJECT NAME	TOTAL PROGRAMMED COST		STATUS					
Intersection Ca	pacity Improvements									
WO1551	MD376	BAY STREET; US 113 TO FLOWER STREET	\$	3,606	Completed					
Resurface/Rehabilitate										
XY7231	-	MILL/GRIND, PATCH & RESURFACE ROADWAY PAVEMENTS AT VARIOUS	\$	9,390	Completed					
XY8231	-	LOCATIONS IN WORCESTER COUNTY AT VARIOUS LOCATIONS IN WORCESTER COUNTY	\$	8,293	Under Construction					
Transportation Alternatives Program										
WANEW7	-	SRTS - TOWN OF BOONSBORO	\$	1,193	FY 2024					