



# **ALLEGANY COUNTY**



**PROJECT:** I-68 Cumberland Viaduct

**DESCRIPTION:** Deck replacement and rehabilitation of Bridge No. 0109600 (the Cumberland Viaduct).

<u>PURPOSE & NEED SUMMARY STATEMENT:</u> The purpose of this project is to replace the deteriorated bridge decks to keep the roadway safe and open to traffic. Replacing the bridge decks before they become poor rated will prevent additional disruptions to this heavily traveled roadway.

STATE GOALS :	<b>Maryland Trai</b>	nsportation Plan	(MTP) G	Soals/Selection Criteria:
	<del>-</del>	=		

X Enhance Safety and Security Serve Communities and Support the Economy

Deliver System Quality Promote Environmental Stewardship

**EXPLANATION:** This bridge, constructed in 1968, is nearing the end of its structural life and is rated in fair condition. Numerous substructure repairs have been made in the past and this project would address the remaining elements of the bridge.

SMART GROWTH STATUS:		Project Not Location Specific		Not Subject to PFA Law
----------------------	--	-------------------------------	--	------------------------

**STATUS:** Engineering underway.

SIGNIFICANT CHANGE FROM FY 2023 - 28 CTP: None.

POTENTIA	L FUNDING S	OURCE:		X SPECIAL		X FEDER	AL	GENERAL	OTHER		
	TOTAL										
PHASE	ESTIMATED	EXPENDED	EXPENDED	CURRENT	BUDGET	PRO	JECTED CAS	H REQUIREM	ENTS	SIX	BALANCE
	COST	THRU	IN	YEAR	YEAR	FOF	R PLANNING	PURPOSES C	NLY	YEAR	то
	(\$000)	2023	2023	2024	2025	2026	2027	2028	2029	TOTAL	COMPLETE
Planning	0	0	0	0	0	0	0	0	0	0	0
Engineering	3,466	731	160	1,053	790	446	446	0	0	2,735	0
Right-of-way	1,000	0	0	0	1,000	0	0	0	0	1,000	0
Utilities	1,500	0	0	0	0	682	818	0	0	1,500	0
Construction	45,000	0	0	0	0	0	4,650	22,050	18,300	45,000	0
Total	50,966	731	160	1,053	1,790	1,128	5,914	22,050	18,300	50,235	0
Federal-Aid	48,134	399	12	1,053	1,690	1,060	5,600	20,948	17,385	47,735	0
Special	2,832	332	148	0	100	68	314	1,103	915	2,500	0
Other	0	0	0	0	0	0	0	0	0	0	0

#### **Classification:**

**STATE - Principal Arterial** 

**FEDERAL** - Interstate

**STATE SYSTEM:** Primary

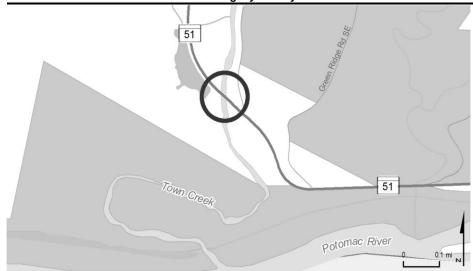
Estimated Annual Average Daily Traffic (vehicles per

<u>day)</u>

CURRENT 30,700 - 48,500

(2023)

PROJECTED 33,700 - 53,400



<u>STATE GOALS:</u> Maryland Transportation Plan (MTP) <u>Goals/Selection Criteria:</u>

| X | Enhance Safety and Security | Serve Communities and Support the Economy | Promote Environmental Stewardship

**EXPLANATION:** This bridge, constructed in 1932, is nearing the end of its structural life and is rated poor. The bridge is a fracture critical structure that, if impacted, would require a significant detour (length and duration).

	<b>PROJECT</b>	: MD 51	, Old Tow	n Road
--	----------------	---------	-----------	--------

**DESCRIPTION:** Replacement of Bridge No. 0104700 on MD 51 over Town Creek.

<u>PURPOSE & NEED SUMMARY STATEMENT:</u> The purpose of this project is to replace a poor rated bridge to keep the roadway safe and open to traffic and to eliminate a fracture critical bridge from the inventory.

SMART GROWTH STATUS:	Project Not Locati	on S	Specific X	Not Subject to PFA Law
Project Inside PFA Project Outside PFA PFA Status Yet to Be Det	ermined		Grandfathered Exception Will E Exception Gran	Be Required

**STATUS:** Engineering underway.

SIGNIFICANT CHANGE FROM FY 2023 - 28 CTP: None.

POTENTIA	<u>al funding s</u>	OURCE:		X SPECIAL		X FEDER	AL	GENERAL	OTHER		
	TOTAL										
PHASE	ESTIMATED	EXPENDED	EXPENDED	CURRENT	BUDGET	PRO	JECTED CAS	H REQUIREM	ENTS	SIX	BALANCE
	COST	THRU	IN	YEAR	YEAR	FOR	RPLANNING	PURPOSES C	NLY	YEAR	то
	(\$000)	2023	2023	2024	2025	2026	2027	2028	2029	TOTAL	COMPLETE
Planning	0	0	0	0	0	0	0	0	0	0	0
Engineering	2,412	880	153	766	766	0	0	0	0	1,532	0
Right-of-way	0	0	0	0	0	0	0	0	0	0	0
Utilities	0	0	0	0	0	0	0	0	0	0	0
Construction	10,343	0	0	0	0	1,338	5,058	3,947	0	10,343	0
Total	12,755	880	153	766	766	1,338	5,058	3,947	0	11,875	0
Federal-Aid	11,824	516	92	741	741	1,271	4,805	3,750	0	11,308	0
Special	931	364	61	25	25	67	253	197	0	567	0
Other	0	0	0	0	0	0	0	0	0	0	0

#### Classification:

**STATE - Minor Collector** 

FEDERAL - Major Collector

**STATE SYSTEM:** Secondary

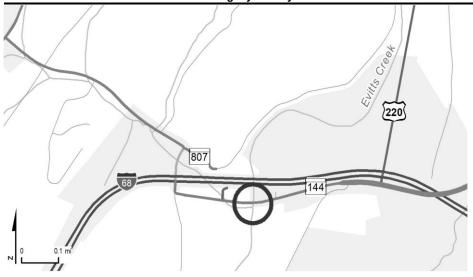
Estimated Annual Average Daily Traffic (vehicles per day)

uay,

CURRENT 2,350 (2023)

(2023)

PROJECTED 2,550



<u>STATE GOALS</u>: Maryland Transportation Plan (MTP) <u>Go</u>als/Selection Criteria:

| X | Enhance Safety and Security | Serve Communities and Support the Economy | Promote Environmental Stewardship

**EXPLANATION:** This bridge, constructed in 1966, is nearing the end of its structural life and is currently rated poor.

PROJECT: MD 144, Naves Cross Road
-----------------------------------

**<u>DESCRIPTION:</u>** Replacement of Bridge No. 0109100 on MD 144 over Evitts Creek.

<u>PURPOSE & NEED SUMMARY STATEMENT:</u> The purpose of this project is to replace a poor rated bridge to keep the roadway safe and open to traffic.

SMART GROWTH STATUS:	Project Not Location	n Specific	X	Not Subject to PFA Law
Project Inside PFA Project Outside PFA PFA Status Yet to Be Det	ermined	Excep	dfathered otion Will E otion Gran	3e Required ted

**STATUS:** Engineering underway.

SIGNIFICANT CHANGE FROM FY 2023 - 28 CTP: New project added to the construction program.

POTENTIA	L FUNDING S	OURCE:		X SPECIAL		X FEDER	AL	GENERAL	OTHER		
	TOTAL										
PHASE	ESTIMATED	EXPENDED	EXPENDED	CURRENT	BUDGET	PRO	ECTED CAS	H REQUIREM	ENTS	SIX	BALANCE
	COST	THRU	IN	YEAR	YEAR	FOR	PLANNING	PURPOSES C	NLY	YEAR	то
	(\$000)	2023	2023	2024	2025	2026	2027	2028	2029	TOTAL	COMPLETE
Planning	0	0	0	0	0	0	0	0	0	0	0
Engineering	1,525	1,046	303	211	140	128	0	0	0	479	0
Right-of-way	11	0	0	3	4	4	0	0	0	11	0
Utilities	0	0	0	0	0	0	0	0	0	0	0
Construction	7,757	0	0	0	0	1,629	6,128	0	0	7,757	0
Total	9,293	1,046	303	214	144	1,761	6,128	0	0	8,247	0
Federal-Aid	7,884	195	0	83	123	1,661	5,822	0	0	7,689	0
Special	1,409	851	303	131	21	100	306	0	0	558	0
Other	0	0	0	0	0	0	0	0	0	0	0

#### **Classification:**

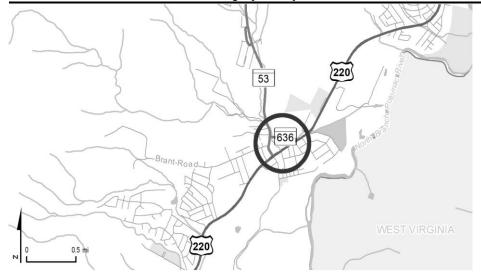
**STATE - Major Collector** 

FEDERAL - Major Collector STATE SYSTEM: Secondary

Estimated Annual Average Daily Traffic (vehicles per day)

CURRENT 3,950 (2023)

PROJECTED 4,350



<u>DESCRIPTION:</u> Roadway and intersection improvements along US 220, MD 53, and MD 636 in Cresaptown, including turn lanes and additional sidewalk connectivity.

<u>PURPOSE & NEED SUMMARY STATEMENT:</u> This project will improve safety and operations in Cresaptown.

SMART GROWTH STATUS:	Project Not Location S	Specific	Not Subject to PFA Lav
Project Inside PFA Project Outside PFA PFA Status Yet to Be Det	ermined	Grandfathere Exception Will Exception Gra	l Be Required

**STATUS:** Engineering underway.

SIGNIFICANT CHANGE FROM FY 2023 - 28 CTP: Construction funding has been reduced by \$6.4 million due to the CTP funding deficit, but D&E remains. This project will be evaluated for construction funding as it advances through the design and engineering phases and additional Transportation Trust Fund revenue becomes available.

POTENTIA	AL FUNDING S	OURCE:		X SPECIAL		X FEDER	AL	GENERAL	OTHER		
	TOTAL										
PHASE	ESTIMATED	EXPENDED	EXPENDED	CURRENT	BUDGET	PRO	JECTED CAS	H REQUIREM	IENTS	SIX	BALANCE
	COST	THRU	IN	YEAR	YEAR	FOF	RPLANNING	PURPOSES C	NLY	YEAR	то
	(\$000)	2023	2023	2024	2025	2026	2027	2028	2029	TOTAL	COMPLETE
Planning	106	117	115	(11)	0	0	0	0	0	(11)	0
Engineering	2,284	134	134	850	650	650	0	0	0	2,150	0
Right-of-way	1,554	0	0	0	0	1,036	518	0	0	1,554	0
Utilities	504	0	0	0	0	252	252	0	0	504	0
Construction	0	0	0	0	0	0	0	0	0	0	0
Total	4,449	252	250	839	650	1,938	770	0	0	4,197	0
Federal-Aid	3,856	131	131	765	585	1,713	662	0	0	3,725	0
Special	593	121	119	74	65	225	108	0	0	472	0
Other	0	0	0	0	0	0	0	0	0	0	0

### Classification:

**STATE - Minor Arterial** 

FEDERAL - Other Principal Arterial

**STATE SYSTEM:** Primary and Secondary

Estimated Annual Average Daily Traffic (vehicles per day)

**CURRENT** 16,800

(2023)

PROJECTED 18,600



PROJECT: US 220, McMullen Highway

**DESCRIPTION:** Study to upgrade and/or relocate US 220 (4.8 miles) and/or MD 53 (3.1 miles) from I-68/US 40 to Cresaptown. This study represents a portion of an approved 2014 Maryland-West Virginia joint study of two Appalachian Development Highway System corridors, I-68 and US 48. The focus of improvements are at the US 220 at MD 53 intersection. Improvements will remove primary truck traffic movements from the central part of Cresaptown. On-road bike lanes are included.

**PURPOSE & NEED SUMMARY STATEMENT:** The US 220 and MD 53 corridors provide access to economic opportunities on the south side of Cumberland. The project will enhance accessibility to area amenities, improve safety along both sides of the roadways, and promote economic development.

SMART GROWTH STATUS:	Project Not Location Sp	pecific Not Subject to PFA Law
Project Inside PFA Project Outside PFA PFA Status Yet to Be Det		Grandfathered Exception Will Be Required Exception Granted

**STATUS:** Project on hold. See Allegany County Line 4 for Cresaptown Improvements.

SIGNIFICANT CHANGE FROM FY 2023 - 28 CTP: None.

POTENTIA	L FUNDING S	OURCE:		X SPECIAL		X FEDER	AL	GENERAL	OTHER		
	TOTAL										
PHASE	ESTIMATED	EXPENDED	EXPENDED	CURRENT	BUDGET				IENTS	SIX	BALANCE
	COST	THRU	IN	YEAR	YEAR				NLY	YEAR	то
	(\$000)	2023	2023	2024	2025	2026	2027	2028	2029	TOTAL	COMPLETE
Planning	4,110	4,110	0	0	0	0	0	0	0	0	0
Engineering	0	0	0	0	0	0	0	0	0	0	0
Right-of-way	0	0	0	0	0	0	0	0	0	0	0
Utilities	0	0	0	0	0	0	0	0	0	0	0
Construction	0	0	0	0	0	0	0	0	0	0	0
Total	4,110	4,110	0	0	0	0	0	0	0	0	0
Federal-Aid	2,136	2,136	0	0	0	0	0	0	0	0	0
Special	1,974	1,974	0	0	0	0	0	0	0	0	0
Other	0	0	0	0	0	0	0	0	0	0	0

### Classification:

**STATE - Intermediate Arterial** 

FEDERAL - Other Principal Arterial

**STATE SYSTEM:** Primary and Secondary

Estimated Annual Average Daily Traffic (vehicles per

<u>day)</u>

CURRENT (US 220) 16,800

(2023) (MD 53) 6,500 - 13,500

PROJECTED (US 220) 18,600

(2043) (MD 53) 7,600 - 17,000

## **MINOR PROJECTS PROGRAM**

(Dollars in Thousands)

STATE HIGHWAY ADMINISTRATION - Allegany County - LINE 6

PROJECT ID	ROUTE NUMBER	PROJECT NAME	TOTAL PROGE COST		STATUS			
Bridge Replacement/Rehabilitation								
AL5441	-	CLEANING AND PAINTING BRIDGES 0112800, 0113000, 0113300, 0113800, AND 0114400	\$	2,721	FY 2025			
AL2221	-	CLEANING AND PAINTING OF BRIDGES 0111600, 0111703, 0111704, 0112000, 0112100, AND 0117700	\$	2,374	Under Construction			
AL2511	MD36	NEW GEORGES CREEK ROAD - DECK REPLACEMENT FOR BRIDGE 0107800 OVER NORTH BRANCH	\$	4,169	Under Construction			
AL2631	MD51	INDUSTRIAL BOULEVARD - DECK REPLACEMENT FOR BRIDGE 0104800 OVER C & O CANAL	\$	5,502	Under Construction			
AL5261	-	CLEANING AND PAINTING OF BRIDGES 0114003, 0114004, 0114103, 0114104, AND 0014700	\$	2,773	Under Construction			
Resurface/Reha	<u>abilitate</u>							
AL2191	IS68	NATIONAL FREEWAY - RESURFACING AND SAFETY IMPROVEMENTS FROM ROCKY GAP ROAD TO STREET ROAD	\$	6,456	Completed			
AL2431	IS68	NATIONAL FREEWAY - RESURFACING AND SAFETY IMPROVEMENTS FROM MV SMITH ROAD TO EAST OF ORLEANS ROAD	\$	5,753	Completed			
AL4461	MD36	MAIN STREET - DRAINAGE IMPROVEMENTS FROM SELDOM SEEN ROAD TO CLICKS CROSSING ROAD	\$	489	Completed			
XY7011	-	RESURFACING ROADWAY PAVEMENTS AT VARIOUS LOCATIONS IN ALLEGANY COUNTY	\$	5,499	Completed			
AL5271	IS68	NATIONAL FREEWAY - SAFETY AND RESURFACING IMPROVEMENTS FROM MD 936 TO MD 55	\$	6,097	FY 2024			
XY8011	-	RESURFACE ROADWAY PAVEMENTS AT VARIOUS LOCATIONS IN ALLEGANY COUNTY	\$	11,092	Under Construction			
afety/Spot Imp	<u>provement</u>							
AL2011	IS68	NATIONAL FREEWAY - GUARDRAIL IMPROVEMENTS FROM MV SMITH ROAD TO EAST OF ORLEANS ROAD	\$	2,046	Completed			
ransportation	Alternatives Program							
AL1021 ALNEW2	-	GAP BORDEN TUNNEL LINING RESTORATION BEL AIR ELEMENTARY SCHOOL PEDESTRIAN BRIDGE - SAFE ROUTE TO SCHOOL	\$ \$	3,833 320	Design Underway FY 2025			
ALNEW3 AL6241	-	TOWPATH REHABILITATION PHASE V BICYCLE AND PEDESTRIAN ROUTE - BALTIMORE STREET ACCESS	\$ \$	1,855 9,709	FY 2025 Under Construction			