
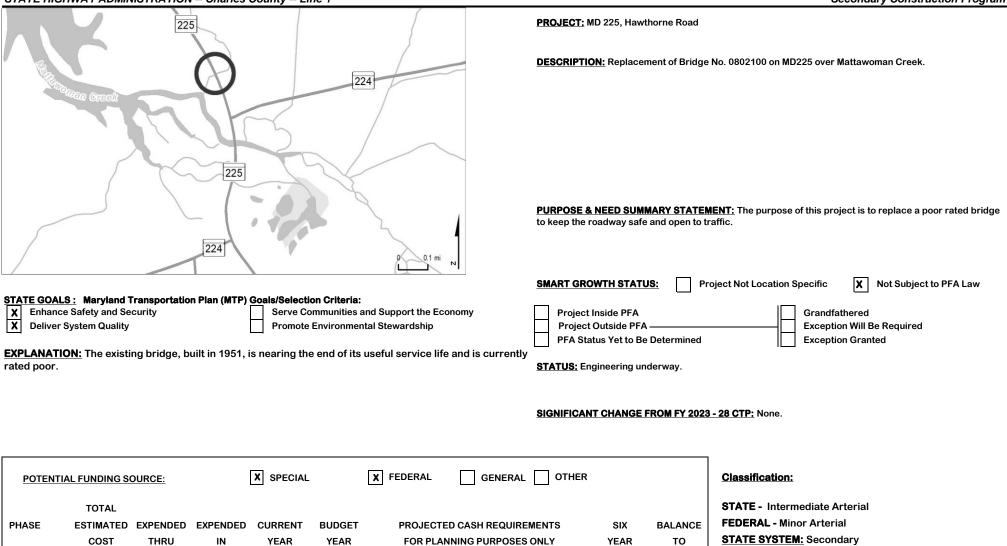


STATE HIGHWAY ADMINISTRATION



CHARLES COUNTY



COMPLETE

day)

(2023)

(2043)

CURRENT

PROJECTED 13,500

STIP REFERENCE #CH1681 12/01/2023

(\$000)

2,069

3,723

2,841

1.216

Planning

Utilities

Total

Engineering

Right-of-way

Construction

Federal-Aid

Special

Other

1.161

1.161

....2026....

1,007

1,007

...2027...

....2028....

...2029...

TOTAL

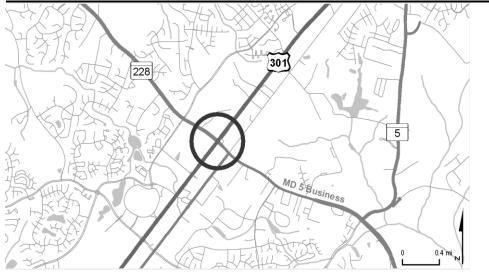
2,069

2,562

2,427

Estimated Annual Average Daily Traffic (vehicles per

11,400



PROJECT: US 301, Crain Highway

DESCRIPTION: Study to upgrade US 301 intersection at MD 228/ MD 5 Business.

<u>PURPOSE & NEED SUMMARY STATEMENT:</u> Project will improve safety and mobility for planned development.

 SMART GROWTH STATUS:
 Project Not Location Specific
 Not Subject to PFA Law

 X
 Project Inside PFA
 Grandfathered

 Project Outside PFA
 Exception Will Be Required

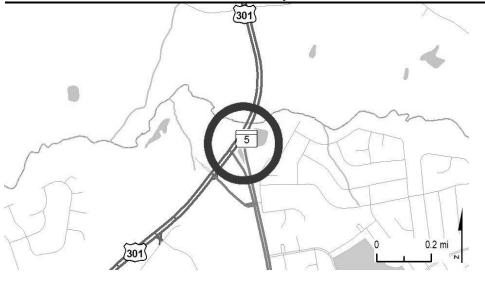
 PFA Status Yet to Be Determined
 Exception Granted

STATUS: Project on hold.

SIGNIFICANT CHANGE FROM FY 2023 - 28 CTP: None.

POTENTIA	AL FUNDING S	OURCE:		X SPECIAL		FEDER/		GENERAL	OTHER			Classificatior	<u>):</u>
	TOTAL											STATE - Prin	cipal Arterial
PHASE	ESTIMATED	EXPENDED	EXPENDED	CURRENT	BUDGET	PROJ	ECTED CAS		IENTS	SIX	BALANCE	FEDERAL - O	ther Principal Arterial
	COST	THRU	IN	YEAR	YEAR	FOR	PLANNING	PURPOSES (ONLY	YEAR	то	STATE SYST	E <u>M:</u> Primary
	(\$000)	2023	2023	2024	2025	2026	2027	2028	2029	TOTAL	COMPLETE	Estimated An	nual Average Daily Traffic (vehicles per
Planning	12,951	12,951	0	0	0	0	0	0	0	0	0	<u>day)</u>	
Engineering	0	0	0	0	0	0	0	0	0	0	0	CURRENT	60,300
Right-of-way	0	0	0	0	0	0	0	0	0	0	0	(2023)	
Utilities	0	0	0	0	0	0	0	0	0	0	0		
Construction	0	0	0	0	0	0	0	0	0	0	0	PROJECTED	83,200
Total	12,951	12,951	0	0	0	0	0	0	0	0	0	(2043)	
Federal-Aid	0	0	0	0	0	0	0	0	0	0	0		
Special	12,951	12,951	0	0	0	0	0	0	0	0	0		
Other	0	0	0	0	0	0	0	0	0	0	0		

STIP REFERENCE #CH2031 12/01/2023



PROJECT: US 301, Crain Highway

DESCRIPTION: Construct a new flyover from southbound US 301 to MD 5 (Mattawoman Beantown Road) to replace US 301 southbound triple left turning movement. Bicycle and pedestrian accommodations to be included where appropriate.

PURPOSE & NEED SUMMARY STATEMENT: US 301 and MD 5 are important commuter routes serving residents in Prince George's County, Charles County and the Southern Maryland region. The project will reduce severe peak hour traffic congestion and accommodate future increase in traffic associated with planned development in southern Prince George's County and Waldorf in Charles County.

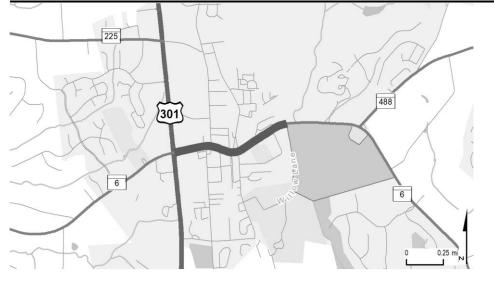
<u>SM/</u>	ART GROWTH STATUS:	Project Not Loca	tion S	pecific		Not Subject to PFA Law
x	Project Inside PFA Project Outside PFA PFA Status Yet to Be Determir	led		Grandfath Exceptior Exceptior	Will B	e Required ted

STATUS: Project on hold.

SIGNIFICANT CHANGE FROM FY 2023 - 28 CTP: None.

POTENTI	AL FUNDING S	OURCE:		SPECIAL		FEDER	AL	GENERAL	OTHER			Classification	<u>:</u>
PHASE	TOTAL ESTIMATED COST	EXPENDED THRU	EXPENDED IN	CURRENT YEAR	BUDGET YEAR			H REQUIREM		SIX YEAR	BALANCE TO	STATE - Prim FEDERAL - O STATE SYSTE	ther Principal Arterial
	(\$000)	2023	2023	2024	2025	2026	2027	2028	2029	TOTAL	COMPLETE	Estimated An	nual Average Daily Traffic (vehicles per
Planning	0	0	0	0	0	0	0	0	0	0	0	<u>day)</u>	
Engineering	0	0	0	0	0	0	0	0	0	0	0	CURRENT	100,800 (US 301)
Right-of-way	0	0	0	0	0	0	0	0	0	0	0	(2023)	
Utilities	0	0	0	0	0	0	0	0	0	0	0		
Construction	0	0	0	0	0	0	0	0	0	0	0	PROJECTED	131,800 (US 301)
Total	0	0	0	0	0	0	0	0	0	0	0	(2043)	
Federal-Aid	I 0	0	0	0	0	0	0	0	0	0	0		
Special	0	0	0	0	0	0	0	0	0	0	0		
Other	0	0	0	0	0	0	0	0	0	0	0		

STIP REFERENCE #CHNEW1 12/01/2023



PROJECT: MD 6, Charles Street

DESCRIPTION: Safety and accessibility improvements between US 301 and Willow Lane. Improvements will include mountable roundabouts that will calm traffic, improve safety, and still allow for heavy vehicle and emergency vehicle access.

PURPOSE & NEED SUMMARY STATEMENT: This project will improve safety and accessibility for vulnerable users along MD 6 and provide streetscape treatments to create a sense of place in La Plata.

 SMART GROWTH STATUS:
 Project Not Location Specific
 Not Subject to PFA Law

 X
 Project Inside PFA
 Grandfathered

 Project Outside PFA
 Exception Will Be Required

 PFA Status Yet to Be Determined
 Exception Granted

STATUS: Engineering underway.

SIGNIFICANT CHANGE FROM FY 2023 - 28 CTP: Construction funding has been reduced by \$7.0 million due to the CTP funding deficit, but D&E remains. This project will be evaluated for construction funding as it advances through the design and engineering phases and additional Transportation Trust Fund revenue becomes available.

POTENTIA	AL FUNDING S	OURCE:		X SPECIAL		X FEDER		GENERAL				Classification:	
	TOTAL											STATE - Minor Arterial	
PHASE	ESTIMATED	EXPENDED	EXPENDED	CURRENT	BUDGET	PRO	ECTED CAS		MENTS	SIX	BALANCE	FEDERAL - Minor Arterial	
	COST	THRU	IN	YEAR	YEAR	FOR	PLANNING	PURPOSES (ONLY	YEAR	то	STATE SYSTEM: Secondary	
	(\$000)	2023	2023	2024	2025	2026	2027	2028	2029	TOTAL	COMPLETE	E Estimated Annual Average Daily Traffic (vehicles pe	<u>er</u>
Planning	0	0	0	0	0	0	0	0	0	0	0) <u>day)</u>	
Engineering	1,397	387	387	260	237	237	237	39	0	1,010	0		
Right-of-way	500	0	0	0	250	250	0	0	0	500	0	(2023)	
Utilities	2,499	0	0	0	0	735	882	882	0	2,499	0		
Construction	0	0	0	0	0	0	0	0	0	0	0		
Total	4,396	387	387	260	487	1,222	1,119	921	0	4,009	0	(2043)	
Federal-Aid	4,070	364	364	257	462	1,124	1,031	833	0	3,706	0		
Special	326	23	23	3	25	99	88	88	0	303	0		
Other	0	0	0	0	0	0	0	0	0	0	0		

MINOR PROJECTS PROGRAM (Dollars in Thousands)

STATE HIGHWAY ADMINISTRATION - Charles County - LINE 5

PROJECT ID	ROUTE NUMBER	PROJECT NAME	TOTAL PROGR COST	STATUS						
Environmental Preservation										
AT0442	-	TREE PLANTING AT VARIOUS LOCATIONS IN CHARLES COUNTY	\$	1,963	Under Construction					
lesurface/Reha	<u>abilitate</u>									
XY8081	-	MILL AND RESURFACING AT VARIOUS LOCATIONS IN CHARLES COUNTY	\$	7,486	Completed					
XY9081	-	SAFETY AND RESURFACING IMPROVEMENTS AT VARIOUS LOCATIONS IN CHARLES COUNTY	\$	8,774	Under Construction					
Safety/Spot Imp	provement									
CH1861	MD228	BERRY ROAD - GEOMETRIC IMPROVEMENTS AT WESTERN PARKWAY	\$	1,404	Under Constructior					
CH2411	MD225	HAWTHORNE ROAD - DRAINAGE IMPROVEMENT - EAST OF PRESWICKE LANE	\$	1,502	Under Constructior					
<u>Fransportation</u>	Alternatives Program									
CH2571	-	INDIAN HEAD TRAILHEAD RESTROOM	\$	360	FY 2024					
CHNEW3	-	MILL HILL ROAD - PEDESTRIAN IMPROVEMENTS - FROM HOMECOMING LANE TO DAVIS ROAD	\$	515	FY 2024					