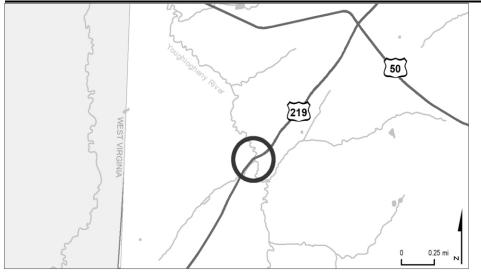


STATE HIGHWAY ADMINISTRATION



GARRETT COUNTY



STATE GOALS : Maryland Transportation Plan (MTP) Goals/Selection Criteria:

X Enhance Safety and Security **Deliver System Quality**

X

Serve Communities and Support the Economy Promote Environmental Stewardship

EXPLANATION: The existing bridge, built in 1927, is nearing the end of its useful service life and is rated poor based on substructure condition.

PROJECT: US 219, Garrett Highway

DESCRIPTION: Replacement of Bridge No. 1102400 over the Youghiogheny River (0.04 miles).

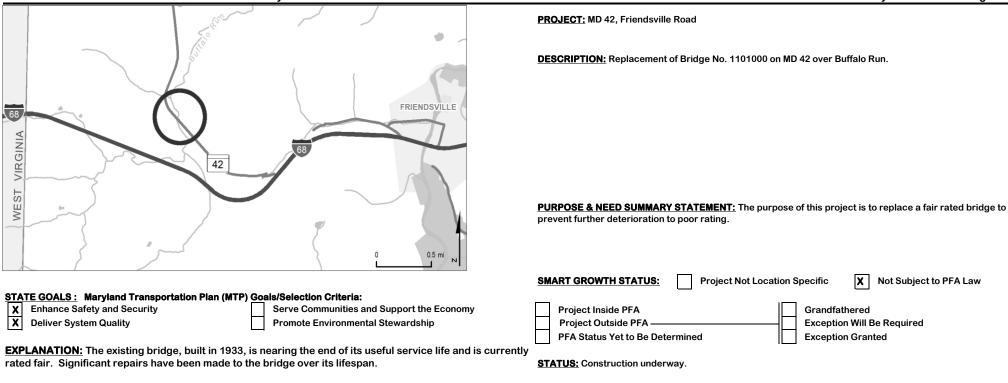
PURPOSE & NEED SUMMARY STATEMENT: The purpose of this project is to replace a poor rated bridge and realign the roadway to improve safety.

SMART GROWTH STATUS: **Project Not Location Specific** Not Subject to PFA Law X Grandfathered Project Inside PFA Project Outside PFA -**Exception Will Be Required** PFA Status Yet to Be Determined **Exception Granted**

STATUS: Engineering and utility work underway.

SIGNIFICANT CHANGE FROM FY 2023 - 28 CTP: The funding increase of \$3.1 million is due to an updated engineer's estimate and additional right-of-way and utility needs.

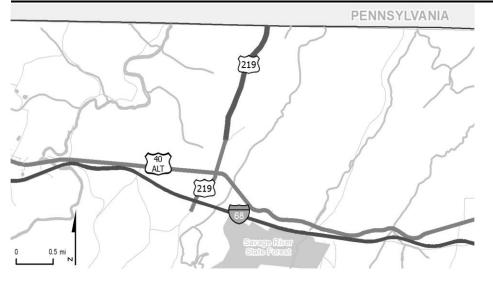
POTENTIA	L FUNDING S	OURCE:		X SPECIAL		X FEDER		GENERAL	OTHER			Classification	<u>::</u>
	TOTAL											STATE - Mind	or Arterial
PHASE	ESTIMATED	EXPENDED	EXPENDED	CURRENT	BUDGET	PROJ	ECTED CAS	H REQUIREM	IENTS	SIX	BALANCE	FEDERAL - Of	ther Principal Arterial
	COST	THRU	IN	YEAR	YEAR	FOR	PLANNING	PURPOSES C	DNLY	YEAR	то	STATE SYSTE	E <u>M:</u> Secondary
	(\$000)	2023	2023	2024	2025	2026	2027	2028	2029	TOTAL	COMPLETE	Estimated An	<u>nual Average Daily Traffic (vehicles per</u>
Planning	0	0	0	0	0	0	0	0	0	0	0	<u>day)</u>	
Engineering	2,311	1,873	631	332	106	0	0	0	0	438	0	CURRENT	1,600
Right-of-way	185	0	0	26	39	39	39	39	3	185	0	(2023)	
Utilities	261	0	0	116	145	0	0	0	0	261	0		
Construction	9,466	0	0	0	644	2,228	2,445	2,313	1,836	9,466	0	PROJECTED	1,800
Total	12,223	1,873	631	474	934	2,267	2,484	2,352	1,839	10,350	0	(2043)	
Federal-Aid	10,644	886	598	420	861	2,147	2,354	2,228	1,748	9,758	0		
Special	1,579	987	33	54	73	120	130	124	91	592	0		
Other	0	0	0	0	0	0	0	0	0	0	0		



SIGNIFICANT CHANGE FROM FY 2023 - 28 CTP: The cost increase of \$2.9 million is due to an unfavorable bid on the construction contract.

POTENTIA	AL FUNDING S	OURCE:		X SPECIAL	X FEDERAL GENERAL OTHER							Classification:		
PHASE	TOTAL ESTIMATED EXPENDED EXPENDED CURRENT COST THRU IN YEAR			BUDGET PROJECTED CASH REQUIREMENTS S YEAR FOR PLANNING PURPOSES ONLY YI						BALANCE TO	STATE - Major Collector FEDERAL - Major Collector <u>STATE SYSTEM:</u> Secondary			
	(\$000)	2023	2023	2024	2025	2026	2027	2028	2029	TOTAL	COMPLETE	Estimated An	nual Average Daily Traffic (vehicles per	
Planning	0	0	0	0	0	0	0	0	0	0	0	<u>day)</u>		
Engineering	1,402	1,339	326	63	0	0	0	0	0	63	0	CURRENT	2,700	
Right-of-way	12	12	3	0	0	0	0	0	0	0	0	(2023)		
Utilities	0	0	0	0	0	0	0	0	0	0	0			
Construction	6,290	1	1	2,078	3,251	960	0	0	0	6,289	0	PROJECTED	3,000	
Total	7,704	1,352	330	2,141	3,251	960	0	0	0	6,352	0	(2043)		
Federal-Aid	6,822	501	250	2,110	3,251	960	0	0	0	6,321	0			
Special	882	851	80	31	0	0	0	0	0	31	0			
Other	0	0	0	0	0	0	0	0	0	0	0			

STIP REFERENCE #GA1961 12/01/2023



PROJECT: US 219, Chestnut Ridge Road

DESCRIPTION: Project to relocate US 219 from Old Salisbury Road to the Pennsylvania State line (1.0 mile). This project represents Maryland's portion of the bi-state US 219 corridor between I-68/ US 40 and Meyersdale, Pennsylvania.

PURPOSE & NEED SUMMARY STATEMENT: US 219 corridor improvements will enhance accessibility and promote economic development.

 SMART GROWTH STATUS:
 Project Not Location Specific
 Not Subject to PFA Law

 Project Inside PFA
 Grandfathered

 X
 Project Outside PFA
 Exception Will Be Required

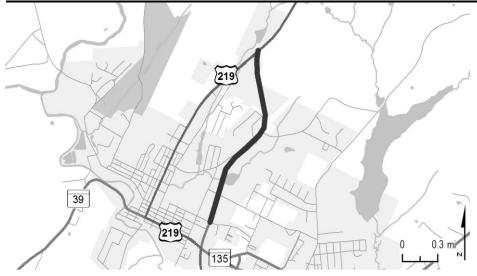
 PFA Status Yet to Be Determined
 Exception Granted

STATUS: The segment between I-68/US40 and Old Salisbury Road is open to service. Remaining segment north of Old Salisbury Road is in planning in partnership with Pennsylvania. The cost shown is Maryland's share only.

SIGNIFICANT CHANGE FROM FY 2023 - 28 CTP: Construction funding has been reduced by \$62.3 million due to the CTP funding deficit, but D&E remains. This project will be evaluated for construction funding as it advances through the design and engineering phases and additional Transportation Trust Fund revenue becomes available.

POTENTIA	AL FUNDING S	OURCE:		X SPECIAL		X FEDER	AL	GENERAL	OTHER			Classificatior	<u>n:</u>
	TOTAL											STATE - Mind	or Arterial
PHASE	ESTIMATED	EXPENDED	EXPENDED	CURRENT	BUDGET	PROJ	IECTED CAS		IENTS	SIX	BALANCE	FEDERAL - O	ther Principal Arterial
	COST	THRU	IN	YEAR	YEAR	FOR	PLANNING	PURPOSES C	DNLY	YEAR	то	STATE SYST	E <u>M:</u> Secondary
	(\$000)	2023	2023	2024	2025	2026	2027	2028	2029	TOTAL	COMPLETE	Estimated An	inual Average Daily Traffic (vehicles per
Planning	6,086	6,065	517	21	0	0	0	0	0	21	0	<u>day)</u>	
Engineering	11,055	0	0	750	2,489	2,986	2,986	1,844	0	11,055	0	CURRENT	5,100
Right-of-way	5,464	0	0	0	0	1,821	1,821	1,822	0	5,464	0	(2023)	
Utilities	0	0	0	0	0	0	0	0	0	0	0		
Construction	0	0	0	0	0	0	0	0	0	0	0	PROJECTED	5,600
Total	22,605	6,065	517	771	2,489	4,807	4,807	3,666	0	16,540	0	(2043)	
Federal-Aid	17,701	2,627	64	752	2,340	4,326	4,326	3,330	0	15,074	0		
Special	4,904	3,438	453	19	149	481	481	336	0	1,466	0		
Other	0	0	0	0	0	0	0	0	0	0	0		

STIP REFERENCE #GA6463 12/01/2023



PROJECT: US 219 Relocated, Oakland Bypass

DESCRIPTION: Relocate US 219 from north of Oakland to MD 135 (2.4 miles).

<u>PURPOSE & NEED SUMMARY STATEMENT:</u> US 219 relocation will divert through traffic, including trucks, from downtown Oakland, improving safety and operations.

 SMART GROWTH STATUS:
 Project Not Location Specific
 Not Subject to PFA Law

 X
 Project Inside PFA
 Grandfathered

 Project Outside PFA
 Exception Will Be Required

 PFA Status Yet to Be Determined
 Exception Granted

STATUS: Project on hold.

SIGNIFICANT CHANGE FROM FY 2023 - 28 CTP: None.

POTENTIAL FUNDING SOURCE:			X SPECIAL		X FEDERAL GENERAL OTHER						Classification:		
	TOTAL											STATE - Inter	mediate Arterial
PHASE	ESTIMATED	EXPENDED	EXPENDED	CURRENT	BUDGET	PRO	ECTED CAS	HREQUIREN	IENTS	SIX	BALANCE	FEDERAL - O	ther Principal Arterial
	COST	THRU	IN	YEAR	YEAR	FOR	PLANNING	PURPOSES C	ONLY	YEAR	то	STATE SYSTE	E <u>M:</u> Primary
	(\$000)	2023	2023	2024	2025	2026	2027	2028	2029	TOTAL	COMPLETE	Estimated An	nual Average Daily Traffic (vehicles per
Planning	1,280	1,280	0	0	0	0	0	0	0	0	0	<u>day)</u>	
Engineering	4,415	4,415	0	0	0	0	0	0	0	0	0	CURRENT	10,900
Right-of-way	4,391	4,391	0	0	0	0	0	0	0	0	0	(2023)	
Utilities	21	21	0	0	0	0	0	0	0	0	0		
Construction	0	0	0	0	0	0	0	0	0	0	0	PROJECTED	14,400
Total	10,106	10,106	0	0	0	0	0	0	0	0	0	(2043)	
Federal-Aid	3,849	3,849	0	0	0	0	0	0	0	0	0		
Special	6,258	6,258	0	0	0	0	0	0	0	0	0		
Other	0	0	0	0	0	0	0	0	0	0	0		

STIP REFERENCE #GA5991 12/01/2023

MINOR PROJECTS PROGRAM (Dollars in Thousands)

STATE HIGHWAY ADMINISTRATION - Garrett County - LINE 5

PROJECT ID	ROUTE NUMBER	PROJECT NAME	TOTAL PROGRA	MMED	STATUS					
Bridge Replacement/Rehabilitation										
GA4221	MD135	MARYLAND HIGHWAY - DECK REPLACEMENT FOR BRIDGE 1101400 OVER LITTLE YOUGHIOGHENY RIVER	\$	5,501	FY 2025					
GA1951	US219	GARRETT HIGHWAY - SMALL STRUCTURE REPLACEMENT - STRUCTURE 11010X0 OVER TRIBUTARY OF YOUGHIOGHENY RIVER	\$	2,403	Under Construction					
GA4601	-	CLEANING AND PAINTING OF BRIDGES 1101100, 1102600, 1104003/04, 1104603/04, 1104900, 1104200, AND 1105003/04	\$	2,664	Under Construction					
Resurface/Reha	<u>abilitate</u>									
GA1521	IS68	NATIONAL FREEWAY - SAFETY AND RESURFACE - WEST OF MD 546 TO ALLEGANY COUNTY LINE	\$	4,534	Completed					
GA1641	MD42	FRIENDSVILLE ROAD - SAFETY AND RESURFACE - BUFFALO RUN STRUCTURE 11010 TO PENNSYLVANIA STATE LINE	\$	4,755	Completed					
GA6871	MD39	HUTTON ROAD - SAFETY AND RESURFACE FROM ASHBY ELLIS ROAD TO US 219	\$	4,224	Completed					
XY7111	-	SAFETY AND RESURFACING IMPROVEMENTS AT VARIOUS LOCATIONS IN GARRET COUNTY	\$	3,745	Completed					
GA1861	MD495	SWANTON ROAD - SAFETY AND RESURFACE FROM DURST ROAD TO US 40 ALT	\$	5,981	FY 2024					
GA4321	MD546	FINZEL ROAD - SAFETY AND RESURFACING IMPROVEMENTS FROM BEALL SCHOOL ROAD TO PENNSYLVANIA STATE LINE	\$	5,475	FY 2025					
GA2521	US219	CHESTNUT RIDGE ROAD - SAFETY AND RESURFACE FROM US 40 ALT TO PENNSYLVANIA STATE LINE	\$	4,111	Under Construction					
XY8111	-	SAFETY AND RESURFACING IMPROVEMENTS AT VARIOUS LOCATIONS IN GARRETT COUNTY	\$	4,882	Under Construction					
ransportation	Alternatives Program									
GA1281	-	CASSELMAN RIVER BRIDGE RESTORATION	\$	4,085	Design Underway					
<u> ruck Weight</u>										
GA4301	IS68	UPGRADE/INSTALLATION OF SCALE EQUIPMENT FINZEL TRUCK WEIGH INSPECTION STATIONS	\$	2,298	Under Construction					