

SHA STATEWIDE

Not Subject to PFA Law

PROJECT: Coordinated Highway Action Response Team (CHART)

X

SMART GROWTH STATUS:

Project Inside PFA

Project Outside PFA -

PFA Status Yet to Be Determined

DESCRIPTION: CHART is SHA's Traffic Incident Management (TIM) Emergency Response program designed to respond to lane-blocking roadway incidents and disabled motorists. It also includes installation of Intelligent Transportation System (ITS) along Interstates, US, and major MD routes. ITS include cameras, traffic detectors, weather sensors, dynamic message signs, web sites, and telecommunication networks.

PURPOSE & NEED SUMMARY STATEMENT: Reduce lane clearance time and improve response time for roadway incidents through the effective use of TIM, ITS, and traffic management as part of a comprehensive Transportation Systems Management and Operations (TSMO) plan in alignment with FHWA's National Roadway Safety Strategy. The program has also garnered praise from local jurisdictions as an effective strategy to aid in congestion mitigation and safety improvements.

Project Not Location Specific

Grandfathered

Exception Granted

Exception Will Be Required

STATE GOALS : Maryland Transportation Plan (MTP) Goals/Selection Criteria:

X Enhance Safety and Security

X Deliver System Quality

X Serve Communities and Support the Economy Promote Environmental Stewardship

EXPLANATION: The CHART program aids in the reduction of secondary crashes, travel time, and congestion while also providing traveler information to the motoring public. CHART prevents nearly 1,000 secondary crashes on average annually and contributes to over \$1 billion in annual user cost savings through non-recurring congestion reduction.

<u>STATUS:</u> This represents a summary of the Statewide CHART program. Specific projects are shown in the System Preservation Minor Projects Program listing within each county where a project is located.

SIGNIFICANT CHANGE FROM FY 2024 - 29 CTP: The decrease of \$48.9 million is the result of funding reductions due to other funding obligations.

POTENTIA	AL FUNDING S	OURCE:		X SPECIAL		X FEDER	AL X	GENERAL	OTHER			Classification:
	TOTAL											STATE - N/A
PHASE	ESTIMATED	EXPENDED	EXPENDED	CURRENT	BUDGET	PRO	JECTED CAS	H REQUIREM	ENTS	SIX	BALANCE	FEDERAL - N/A
	COST	THRU	IN	YEAR	YEAR	FOF	R PLANNING	PURPOSES C	ONLY	YEAR	то	STATE SYSTEM: N/A
	(\$000)	2024	2024	2025	2026	2027	2028	2029	2030	TOTAL	COMPLETE	Estimated Annual Average Daily Traffic (vehicles per
Planning	36,231	27,277	2,473	3,374	1,116	1,116	1,116	1,116	1,116	8,954	0	<u>day)</u>
Engineering	39,190	16,861	2,497	3,200	5,700	3,369	3,520	3,520	3,020	22,329	0	CURRENT N/A
Right-of-way	0	0	0	0	0	0	0	0	0	0	0	(2024)
Utilities	1,499	249	39	0	150	200	300	300	300	1,250	0	
Construction	40,435	27,934	232	0	1,501	2,000	3,000	3,000	3,000	12,501	0	PROJECTED N/A
Total	117,354	72,320	5,241	6,574	8,467	6,685	7,936	7,936	7,436	45,034	0	(2044)
Federal-Aid	86,409	44,638	4,252	6,086	7,791	6,047	7,444	7,452	6,952	41,772	0	
Special	30,945	27,683	989	488	677	638	492	484	484	3,263	0	
Other	0	0	0	0	0	0	0	0	0	0	0	

STIP REFERENCE #State1 12/1/2024



Primary Construction Program

STATE HIGHWAY ADMINISTRATION -- State Wide -- Line 2



STATE GOALS : Maryland Transportation Plan (MTP) Goals/Selection Criteria:

X Enhance Safety and Security

X Deliver System Quality

X Serve Communities and Support the Economy X Promote Environmental Stewardship

EXPLANATION: This program supports pedestrian and Vision Zero safety improvements, community revitalization and other efforts to encourage pedestrian usage of sidewalks along SHA highways. It also provides safer access to transit service for both bus and fixed rail systems.

PROJECT: Sidewalk Program

DESCRIPTION: This program provides matching funds for the construction of sidewalks adjacent to SHA highways.

PURPOSE & NEED SUMMARY STATEMENT: Program supports community revitalization efforts and efforts to encourage pedestrian usage of sidewalks along SHA highways.

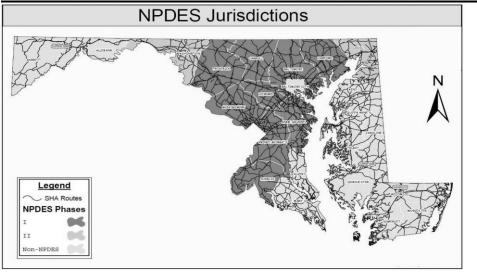
	SMART GROWTH STATUS:	Project Not Location	Specific X	Not Subject to PFA Law
ĺ	Project Inside PFA		Grandfathered	
	Project Outside PFA ——		Exception Will E	Be Required
	PFA Status Yet to Be Dete	rmined	Exception Gran	ted

<u>STATUS:</u> Individual projects are shown in the System Preservation Minor Projects Program pages in the county where the project is located.

SIGNIFICANT CHANGE FROM FY 2024 - 29 CTP: The increase of \$64.7 million reflects MDOT's commitment to sidewalk projects throughout the State. This includes a partial restoration of funding from the Draft CTP. See Statewide PIF Line 6 for additional funding dedicated to Complete Streets initiatives.

POTENTIA	L FUNDING S	OURCE:		X SPECIAL		X FEDER		GENERAL	OTHER			Classificatior	<u>ı.</u>
	TOTAL											STATE - N/A	
PHASE	ESTIMATED	EXPENDED	EXPENDED	CURRENT	BUDGET	PROJ	ECTED CAS		IENTS	SIX	BALANCE	FEDERAL - N	/Α
	COST	THRU	IN	YEAR	YEAR	FOR	PLANNING	PURPOSES C	DNLY	YEAR	то	STATE SYSTI	<u>EM:</u> N/A
	(\$000)	2024	2024	2025	2026	2027	2028	2029	2030	TOTAL	COMPLETE	Estimated An	<u>nual Average Daily Traffic (vehicles per</u>
Planning	2,083	658	53	100	265	265	265	265	265	1,425	0	<u>day)</u>	
Engineering	37,891	10,977	3,903	2,020	4,303	7,327	5,080	5,485	2,699	26,914	0	CURRENT	N/A
Right-of-way	263	263	131	0	0	0	0	0	0	0	0	(2024)	
Utilities	694	294	81	400	0	0	0	0	0	400	0		
Construction	112,076	16,033	5,507	7,675	17,592	28,405	11,786	20,568	10,016	96,043	0	PROJECTED	N/A
Total	153,007	28,225	9,675	10,195	22,160	35,997	17,132	26,317	12,980	124,782	0	(2044)	
Federal-Aid	117,564	15,825	6,488	7,901	18,656	28,977	14,135	21,370	10,700	101,739	0		
Special	35,443	12,400	3,186	2,294	3,504	7,021	2,997	4,947	2,280	23,043	0		
Other	0	0	0	0	0	0	0	0	0	0	0		

STIP REFERENCE #State2 12/1/2024



STATE GOALS : Maryland Transportation Plan (MTP) Goals/Selection Criteria:

Enhance Safety and Security **Deliver System Quality**

X

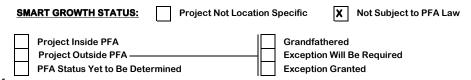
X Serve Communities and Support the Economy Х Promote Environmental Stewardship

EXPLANATION: The SHA is required to adhere to the Chesapeake Bay TMDL and local TMDLs as a result of its National Pollutant Discharge Elimination System (NPDES) Municipal Separate Storm Sewer System Permit (MS4). This programmatic effort is needed to ensure permit compliance and supports the ultimate goal of improved water quality in Maryland streams, creeks, rivers, and the Chesapeake Bay.

PROJECT: Total Maximum Daily Load (TMDL)

DESCRIPTION: Plan, design, and construct storm water controls and alternative water quality improvement strategies in Maryland counties in order to meet the US Environmental Protection Agency (EPA) Chesapeake Bay Total Maximum Daily Load (TMDL) requirements. These strategies support the goal of protecting and restoring the Chesapeake Bay watershed. The implementation will follow the State of Maryland's commitment in its Watershed Implementation Plan.

PURPOSE & NEED SUMMARY STATEMENT: The SHA is required to adhere to the Chesapeake Bay TMDL and local TMDLs as a result of its National Pollutant Discharge Elimination System (NPDES) Municipal Separate Storm Sewer System Permit (MS4). This programmatic effort is needed to ensure permit compliance and supports the ultimate goal of improved water quality in Maryland streams, creeks, rivers, and the Chesapeake Bay.



STATUS: Planning, engineering, right-of-way, and construction underway.

SIGNIFICANT CHANGE FROM FY 2024 - 29 CTP: The increase of \$14.5 million is to support continued MS-4 Permit-related maintenance and compliance efforts.

POTENTIA	L FUNDING S	OURCE:		X SPECIAL		X FEDER	AL	GENERAL	OTHER			<u>Classification</u>	:
	TOTAL											STATE - N/A	
PHASE	ESTIMATED	EXPENDED	EXPENDED	CURRENT	BUDGET	PRO	JECTED CAS	HREQUIREM	IENTS	SIX	BALANCE	FEDERAL - N/	A
	COST	THRU	IN	YEAR	YEAR	FOR	PLANNING	PURPOSES C	DNLY	YEAR	то	STATE SYSTE	<u>M:</u> N/A
	(\$000)	2024	2024	2025	2026	2027	2028	2029	2030	TOTAL	COMPLETE	Estimated Ani	nual Average Daily Traffic (vehicles per
Planning	48,299	33,524	2,353	2,900	2,000	2,375	2,500	2,500	2,500	14,775	0	<u>day)</u>	
Engineering	170,595	148,094	231	2,980	3,000	3,021	4,500	4,500	4,500	22,501	0	CURRENT	N/A
Right-of-way	9,458	5,958	345	0	500	0	1,000	1,000	1,000	3,500	0	(2024)	
Utilities	35	35	2	0	0	0	0	0	0	0	0		
Construction	456,152	335,079	6,423	12,777	14,535	21,924	28,109	19,375	24,354	121,073	0	PROJECTED	N/A
Total	684,538	522,689	9,354	18,657	20,035	27,320	36,109	27,375	32,354	161,849	0	(2044)	
Federal-Aid	226,237	136,828	4,217	11,749	12,807	5,753	23,052	13,590	22,459	89,409	0		
Special	458,301	385,861	5,137	6,908	7,228	21,567	13,057	13,785	9,895	72,440	0		
Other	0	0	0	0	0	0	0	0	0	0	0		

STIP REFERENCE #State3 12/1/2024



STATE GOALS : Maryland Transportation Plan (MTP) Goals/Selection Criteria:

Enhance Safety and Security

X Deliver System Quality

X Serve Communities and Support the Economy X Promote Environmental Stewardship

EXPLANATION: A strategically placed and interconnected network of electric vehicle chargers will provide the infrastructure to support increased adoption of electric vehicles across Maryland and reduce carbon emissions from vehicular travel. The network will be developed to maximize deployment of electric vehicle chargers utilizing third party funding to match federal funds.

PROJECT: NEVI Program

DESCRIPTION: The National Electric Vehicle Infrastructure (NEVI) Program will create a network of convenient, reliable, affordable, and equitable electric vehicle chargers along Maryland's designated alternative fuel corridors, which are major highways, and within communities along public roads or publicly accessible locations. Contributions from third parties will be utilized to match federal funds.

PURPOSE & NEED SUMMARY STATEMENT: To provide a network of electric vehicle chargers that contribute to the acceleration of equitable adoption of electric vehicles, including for those who cannot reliably charge at home, reduce transportation-related greenhouse gas emissions, help put Maryland on a path of net-zero emissions and improve the mobility of passenger and commercial electric vehicles.

SMART GROWTH STATUS:	X Project Not Location	Specific	Not Subject to PFA Law
Project Inside PFA Project Outside PFA — PFA Status Yet to Be Det	ermined		thered on Will Be Required on Granted

<u>STATUS:</u> Construction on NEVI - Round 1 will begin in early CY 2025 with completion of 23 sites by early 2026. Round 2 procurement is underway. The project cash flows reflect NEVI Rounds 1 through 3.

SIGNIFICANT CHANGE FROM FY 2024 - 29 CTP: The allocation increase of \$5.4 million is due to the receipt of an Electric Vehicle Charger Reliability and Accessibility Accelerator Program grant.

POTENTIA	AL FUNDING SO	OURCE:		SPECIAL		X FEDER	AL	GENERAL	OTHER			Classification	<u>.</u>
	TOTAL											STATE - N/A	
PHASE	ESTIMATED	EXPENDED	EXPENDED	CURRENT	BUDGET	PRO	ECTED CAS		ENTS	SIX	BALANCE	FEDERAL - N/	A
	COST	THRU	IN	YEAR	YEAR	FOR	PLANNING	PURPOSES C	ONLY	YEAR	то	STATE SYSTE	<u>M:</u> N/A
	(\$000)	2024	2024	2025	2026	2027	2028	2029	2030	TOTAL	COMPLETE		nual Average Daily Traffic (vehicles per
Planning	0	0	0	0	0	0	0	0	0	0	0	<u>day)</u>	
Engineering	2,200	200	200	500	500	500	500	0	0	2,000	0	CURRENT	N/A
Right-of-way	0	0	0	0	0	0	0	0	0	0	0	(2024)	
Utilities	0	0	0	0	0	0	0	0	0	0	0		
Construction	66,019	0	0	3,000	13,500	10,780	13,900	11,819	3,998	56,997	9,022	PROJECTED	N/A
Total	68,219	200	200	3,500	14,000	11,280	14,400	11,819	3,998	58,997	9,022	(2044)	
Federal-Aid	68,219	200	200	3,500	14,000	11,280	14,400	11,819	3,998	58,997	9,022		
Special	0	0	0	0	0	0	0	0	0	0	0		
Other	0	0	0	0	0	0	0	0	0	0	0		

STIP REFERENCE #AZ3401 12/1/2024



STATE GOALS : Maryland Transportation Plan (MTP) Goals/Selection Criteria:

Enhance Safety and Security X **Deliver System Quality**

X

X Serve Communities and Support the Economy Х Promote Environmental Stewardship

EXPLANATION: This program supports the development and implementation of strategies, activities and projects that will reduce transportation emissions.

PROJECT: Carbon Reduction Program

DESCRIPTION: The Carbon Reduction Program (CRP) will reduce transportation emissions through the development of State carbon reduction strategies and by funding projects designed to reduce transportation emissions.

PURPOSE & NEED SUMMARY STATEMENT: CRP funding may be used on a wide range of projects that support the reduction of transportation emissions. Examples include, but are not limited to, public transportation facilities, congestion management technologies, energy-efficient traffic control devices and street lighting, and efforts to reduce the environmental and community impacts of freight movement.

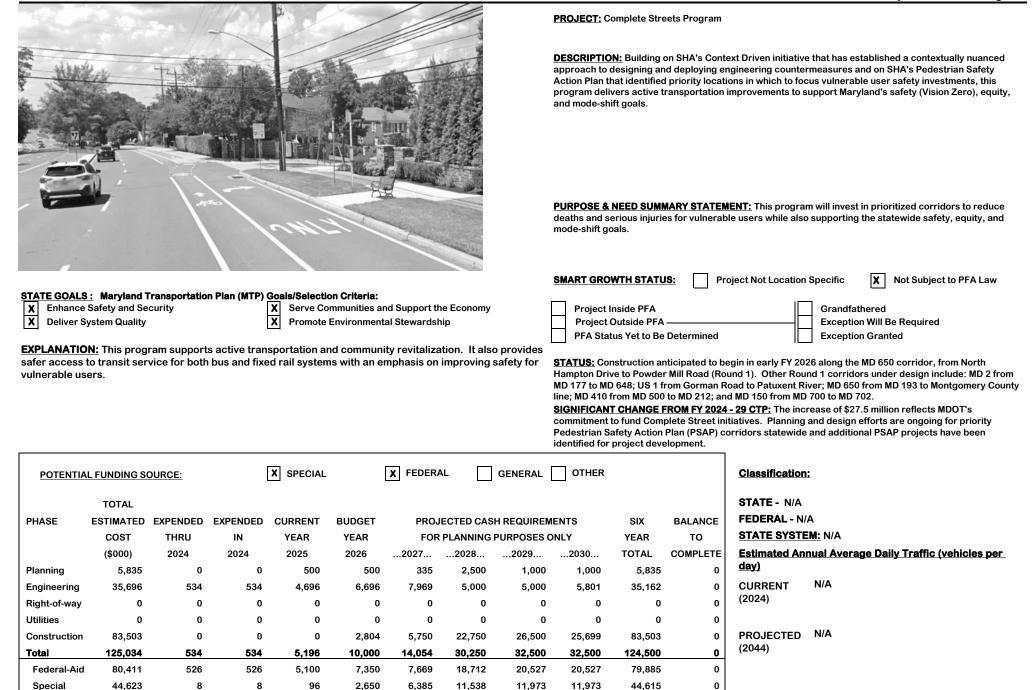
<u>sm</u>	ART GROWTH STATUS:	X Project Not Loc	ation	Specific		Not Subject to PFA Law
	Project Inside PFA			Grandfat	hered	
	Project Outside PFA ——			Exception	n Will E	Be Required
	PFA Status Yet to Be Dete	ermined		Exceptio	n Gran	ted

STATUS: This represents a summary of available Carbon Reduction Program funding. The program provides \$94.4M in federal funding from the Infrastructure Investment and Jobs Act, which will be programmed over the FY 2025-2030 CTP period. Initial project development activities are underway.

SIGNIFICANT CHANGE FROM FY 2024 - 29 CTP: In coordination with regional Metropolitan Planning Organizations (MPOs) and local jurisdiction partners, MDOT has awarded \$36.3 million in local projects as part of this year's competitive funding round. The next round of CRP funding will open for applications in late January, 2025.

POTENTIA	L FUNDING S	OURCE:		SPECIAL		X FEDER	AL	GENERAL				Classification	:
	TOTAL											STATE - N/A	
PHASE	ESTIMATED	EXPENDED	EXPENDED	CURRENT	BUDGET	PRO	JECTED CAS	H REQUIREM	IENTS	SIX	BALANCE	FEDERAL - N/	Α
	COST	THRU	IN	YEAR	YEAR	FOF	PLANNING	PURPOSES C	ONLY	YEAR	то	STATE SYSTE	<u>M:</u> N/A
	(\$000)	2024	2024	2025	2026	2027	2028	2029	2030	TOTAL	COMPLETE	Estimated Ann	<u>nual Average Daily Traffic (vehicles per</u>
Planning	0	0	0	0	0	0	0	0	0	0	0	<u>day)</u>	
Engineering	18,875	0	0	1,510	3,020	3,020	3,775	3,775	3,775	18,875	0	CURRENT	N/A
Right-of-way	4,720	0	0	378	755	755	944	944	944	4,720	0	(2024)	
Utilities	4,720	0	0	378	755	755	944	944	944	4,720	0		
Construction	66,064	0	0	5,285	10,570	10,570	13,213	13,213	13,213	66,064	0	PROJECTED	N/A
Total	94,379	0	0	7,551	15,100	15,100	18,876	18,876	18,876	94,379	0	(2044)	
Federal-Aid	94,379	0	0	7,551	15,100	15,100	18,876	18,876	18,876	94,379	0		
Special	0	0	0	0	0	0	0	0	0	0	0		
Other	0	0	0	0	0	0	0	0	0	0	0		

STIP REFERENCE #State5 12/1/2024




STIP REFERENCE #State6 12/1/2024

Other

Primary Construction Program

STATE HIGHWAY ADMINISTRATION -- State Wide -- Line 7



STATE GOALS : Maryland Transportation Plan (MTP) Goals/Selection Criteria:

X Enhance Safety and Security

X Deliver System Quality

 X
 Serve Communities and Support the Economy

 X
 Promote Environmental Stewardship

EXPLANATION: This program supports the planning, design and implementation of activities and projects that will make surface transportation systems and affected communities more resilient to extreme weather events and other natural hazards.

PROJECT: PROTECT Program

DESCRIPTION: The Promoting Resilient Operations for Transformative, Efficient, and Cost-Saving Transportation (PROTECT) Program will help make surface transportation systems more resilient to natural hazards, including climate change, sea level rise, flooding, extreme weather events, and other natural disasters.

<u>PURPOSE & NEED SUMMARY STATEMENT:</u> PROTECT Program funding may be used to support resilience planning and design activities, resilience-related infrastructure improvements, community resilience and evacuation route activities, and efforts that address at-risk coastal infrastructure.

SMART GROWTH STATUS:	X Project Not Location S	Specific Not Subject to PFA Law
Project Inside PFA Project Outside PFA — PFA Status Yet to Be Dete	ermined	Grandfathered Exception Will Be Required Exception Granted

<u>STATUS:</u> This represents a summary of available PROTECT Program funding. Individual projects will be included in the System Preservation Minor Projects Program of each respective MDOT modal agency as they advance. \$41.3M will be used for the Maryland Port Administration's DMT Resiliency and Flood Mitigation Project.

SIGNIFICANT CHANGE FROM FY 2024 - 29 CTP:



POTENTIA	AL FUNDING S	OURCE:		SPECIAL		X FEDER	AL	GENERAL				Classification	<u>.</u>
	TOTAL											STATE - N/A	
PHASE	ESTIMATED	EXPENDED	EXPENDED	CURRENT	BUDGET	PRO	JECTED CAS	H REQUIREN	IENTS	SIX	BALANCE	FEDERAL - N/	Α
	COST	THRU	IN	YEAR	YEAR	FOF	PLANNING	PURPOSES C	ONLY	YEAR	то	STATE SYSTE	<u>M:</u> N/A
	(\$000)	2024	2024	2025	2026	2027	2028	2029	2030	TOTAL	COMPLETE	Estimated An	nual Average Daily Traffic (vehicles per
Planning	0	0	0	0	0	0	0	0	0	0	0	<u>day)</u>	
Engineering	10,731	0	0	859	1,717	1,717	2,146	2,146	2,146	10,731	0	CURRENT	N/A
Right-of-way	5,366	0	0	429	859	859	1,073	1,073	1,073	5,366	0	(2024)	
Utilities	5,366	0	0	429	859	859	1,073	1,073	1,073	5,366	0		
Construction	85,850	0	0	6,868	13,736	13,736	17,170	17,170	17,170	85,850	0	PROJECTED	N/A
Total	107,313	0	0	8,585	17,171	17,171	21,462	21,462	21,462	107,313	0	(2044)	
Federal-Aid	96,582	0	0	7,726	15,454	15,454	19,316	19,316	19,316	96,582	0		
Special	10,731	0	0	859	1,717	1,717	2,146	2,146	2,146	10,731	0		
Other	0	0	0	0	0	0	0	0	0	0	0		

STIP REFERENCE #State7 12/1/2024



STATE GOALS : Maryland Transportation Plan (MTP) Goals/Selection Criteria:

X Enhance Safety and Security **Deliver System Quality**

X

X Serve Communities and Support the Economy X Promote Environmental Stewardship

EXPLANATION: The Smart Traffic Signals will improve traffic operations and reduce congestion.

PROJECT: Traffic Relief Plan (Phase 2) Smart Traffic Signals

DESCRIPTION: The system uses real-time traffic conditions and computer software that adjusts the timing of traffic signals, synchronizes the entire corridor, and effectively deploys artificial intelligence to keep traffic moving.

PURPOSE & NEED SUMMARY STATEMENT: Deploying cutting-edge Smart Traffic Signals will improve traffic operations and ease congestion.

SMART GROWTH STATUS: **Project Not Location Specific** Not Subject to PFA Law X Grandfathered Project Inside PFA Project Outside PFA -**Exception Will Be Required** PFA Status Yet to Be Determined **Exception Granted**

STATUS: Engineering and Construction underway.

SIGNIFICANT CHANGE FROM FY 2024 - 29 CTP: The cost increase of \$1.4 million is due to an increase in recent projects' construction costs.

POTENTIA	L FUNDING S	OURCE:		X SPECIAL		X FEDER		GENERAL	X OTHER			Classification:
	TOTAL											STATE - N/A
PHASE	ESTIMATED	EXPENDED	EXPENDED	CURRENT	BUDGET	PROJ	ECTED CAS	HREQUIREM	IENTS	SIX	BALANCE	FEDERAL - N/A
	COST	THRU	IN	YEAR	YEAR	FOR	PLANNING	PURPOSES C	DNLY	YEAR	то	STATE SYSTEM: N/A
	(\$000)	2024	2024	2025	2026	2027	2028	2029	2030	TOTAL	COMPLETE	Estimated Annual Average Daily Traffic (vehicles per
Planning	3,126	1,416	155	342	342	342	342	342	0	1,710	0	<u>day)</u>
Engineering	4,399	2,044	188	276	414	555	555	555	0	2,355	0	CURRENT N/A
Right-of-way	0	0	0	0	0	0	0	0	0	0	0	(2024)
Utilities	414	48	0	42	39	20	127	138	0	366	0	
Construction	43,932	13,395	4,516	2,051	8,395	6,217	8,042	5,832	0	30,537	0	PROJECTED N/A
Total	51,870	16,902	4,859	2,711	9,190	7,134	9,066	6,867	0	34,968	0	(2044)
Federal-Aid	38,611	10,679	4,347	2,383	7,321	5,692	7,152	5,384	0	27,932	0	
Special	13,120	6,084	512	328	1,869	1,442	1,914	1,483	0	7,036	0	
Other	140	140	0	0	0	0	0	0	0	0	0	

STIP REFERENCE #State8 12/1/2024



PROJECT: Washington Region - Stream and Wetland Mitigation

DESCRIPTION: Provide stream and wetland restoration, creation, and enhancement in multiple watersheds in the Washington Region. Multiple sites have been developed to provide new and restored streams and wetlands to support projects such as the American Legion Bridge and I-270 corridor or other projects in the region.

<u>PURPOSE & NEED SUMMARY STATEMENT:</u> The purpose is to provide mitigation for unavoidable impacts to streams and wetlands, improve water quality, and protect the environment.

SMART GROWTH STATUS:	Project Not Loca	ation Specific	X Not S	ubject to PFA Law
Project Inside PFA Project Outside PFA PFA Status Yet to Be Det	ermined	Except	fathered tion Will Be Requ tion Granted	uired

STATUS: Engineering underway.

SIGNIFICANT CHANGE FROM FY 2024 - 29 CTP: None.

POTENTIA	AL FUNDING S	OURCE:		X SPECIAL		X FEDER	AL 🗌	GENERAL				Classificatior	<u>:</u>
	TOTAL											STATE - Prin	cipal Arterial
PHASE	ESTIMATED	EXPENDED	EXPENDED	CURRENT	BUDGET	PRO	ECTED CAS	H REQUIREN	IENTS	SIX	BALANCE	FEDERAL - In	terstate
	COST	THRU	IN	YEAR	YEAR	FOR	PLANNING	PURPOSES C	DNLY	YEAR	то	STATE SYST	E <u>M:</u> Primary
	(\$000)	2024	2024	2025	2026	2027	2028	2029	2030	TOTAL	COMPLETE	Estimated An	nual Average Daily Traffic (vehicles per
Planning	0	0	0	0	0	0	0	0	0	0	0	<u>day)</u>	
Engineering	9,636	8,571	98	1,065	0	0	0	0	0	1,065	0	CURRENT	N/A
Right-of-way	0	0	0	0	0	0	0	0	0	0	0	(2024)	
Utilities	0	0	0	0	0	0	0	0	0	0	0		
Construction	(0)	(0)	0	0	0	0	0	0	0	0	0	PROJECTED	N/A
Total	9,636	8,571	98	1,065	0	0	0	0	0	1,065	0	(2044)	
Federal-Aid	8,666	8,066	2,052	600	0	0	0	0	0	600	0		
Special	970	505	(1,954)	465	0	0	0	0	0	465	0		
Other	0	0	0	0	0	0	0	0	0	0	0		

STIP REFERENCE #AZ0481 12/1/2024



PROJECT: I-270, Eisenhower Memorial Highway and I-495 Capital Beltway - Phase 1 South

DESCRIPTION: This project will replace the American Legion Bridge and other bridges in the corridor to today's standards, provide three miles of accessible sidewalks, three miles of accessible shared use paths, and two miles of bike lanes, provide new ramp connections to support interstate transit, provide nine miles of new and extended sound barriers and reconstruct 5 miles of existing sound barriers, rehabilitate existing general-purpose lanes, ramps, and side roads, upgrade seven interchanges, and provide high-occupancy toll lanes to support carpooling and transit. This is a Project Labor Agreement candidate project.

PURPOSE & NEED SUMMARY STATEMENT: This project represents the first step in creating a new multimodal future for the corridor by enabling more reliable and more frequent transit operations and transportation management demand practices. It will also address state of good repair, including the American Legion Bridge, improve access to jobs, improve bicycle and pedestrian access, and enhance safety in the corridor by reducing the extent and duration of congestion.

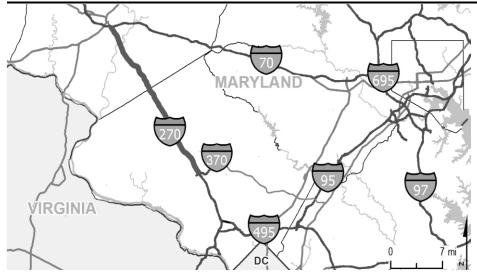
SI	MART GROWTH STATUS:	Project Not	Location S	Specific	Not Sub	ject to PFA Law
X	Project Inside PFA			Grandfathe	ered	
	Project Outside PFA —			Exception	Will Be Requir	ed
	PFA Status Yet to Be Dete	ermined		Exception	Granted	

STATUS: Preliminary engineering underway. Work is continuing to secure grant funding for the project and to analyze state of good repair needs and timeline for the American Legion Bridge. Project cashflows related to developing procurement documents for construction have been delayed as construction funding has not been secured.

SIGNIFICANT CHANGE FROM FY 2024 - 29 CTP: \$1.0 million in Planning funding has been added to support project development coordination activities with Montgomery County's Bus Rapid Transit corridors initiative.

POTENTIA	L FUNDING S	DURCE:		X SPECIAL		X FEDERA		GENERAL				Classification	<u>:</u>
	TOTAL											STATE - Prine	cipal Arterial
PHASE	ESTIMATED	EXPENDED	EXPENDED	CURRENT	BUDGET	PROJ	ECTED CAS	H REQUIREM	IENTS	SIX	BALANCE	FEDERAL - In	terstate
	COST	THRU	IN	YEAR	YEAR	FOR	PLANNING	PURPOSES C	ONLY	YEAR	то	STATE SYSTE	EM: Primary
	(\$000)	2024	2024	2025	2026	2027	2028	2029	2030	TOTAL	COMPLETE		<u>nual Average Daily Traffic (vehicles per</u>
Planning	62,010	60,956	679	527	527	0	0	0	0	1,054	0	<u>day)</u>	
Engineering	132,000	54,874	22,912	9,000	2,000	2,000	25,000	25,000	12,000	75,000	2,126	CURRENT	N/A
Right-of-way	7,000	0	0	0	0	0	1,000	6,000	0	7,000	0	(2024)	
Utilities	0	0	0	0	0	0	0	0	0	0	0		
Construction	0	0	0	0	0	0	0	0	0	0	0	PROJECTED	N/A
Total	201,010	115,830	23,591	9,527	2,527	2,000	26,000	31,000	12,000	83,054	2,126	(2044)	
Federal-Aid	100,031	19,761	11,738	8,550	1,900	1,900	24,750	29,750	11,400	78,250	2,020		
Special	100,979	96,069	11,853	977	627	100	1,250	1,250	600	4,804	106		
Other	0	0	0	0	0	0	0	0	0	0	0		

STIP REFERENCE #AW0734 12/1/2024



PROJECT: I-270, Eisenhower Memorial Highway and I-495 Capital Beltway - Phase 1 North

DESCRIPTION: This study will consider a range of equitable and environmentally sensitive transportation solutions including transit and transportation demand management options for near-term, mid-term, and long-term implementation that address the transportation needs of the corridor.

PURPOSE & NEED SUMMARY STATEMENT: Improve the I-270 corridor transit options and multimodal access including safe access for bicycles and pedestrians, improve reliability and safety of the transportation network, mitigate congestion, and spur inclusive economic development.

<u>SM</u>	ART GROWTH STATUS:	Project Not Loca	tion S	pecific X	Not Subject to PFA Law
	Project Inside PFA			Grandfathered	
	Project Outside PFA ——		$-\Box$	Exception Will I	Be Required
	PFA Status Yet to Be Dete	rmined		Exception Grar	nted

<u>STATUS:</u> Planning underway to perform a multimodal environmental study.

SIGNIFICANT CHANGE FROM FY 2024 - 29 CTP: The cost decrease of \$25.5 million is the result of funding reductions due to other funding obligations.

POTENTIA	L FUNDING SC	DURCE:		X SPECIAL		X FEDER	AL 🗌	GENERAL	OTHER			Classification:
	TOTAL											STATE - Principal Arterial
PHASE	ESTIMATED	EXPENDED	EXPENDED	CURRENT	BUDGET	PROJ	ECTED CAS	HREQUIREM	IENTS	SIX	BALANCE	FEDERAL - Interstate
	COST	THRU	IN	YEAR	YEAR	FOR	PLANNING	PURPOSES C	DNLY	YEAR	то	STATE SYSTEM: Primary
	(\$000)	2024	2024	2025	2026	2027	2028	2029	2030	TOTAL	COMPLETE	Estimated Annual Average Daily Traffic (vehicles per
Planning	25,000	172	172	500	500	500	8,000	10,000	5,328	24,828	0	<u>day)</u>
Engineering	0	0	0	0	0	0	0	0	0	0	0	
Right-of-way	0	0	0	0	0	0	0	0	0	0	0	(2024)
Utilities	0	0	0	0	0	0	0	0	0	0	0	
Construction	0	0	0	0	0	0	0	0	0	0	0	
Total	25,000	172	172	500	500	500	8,000	10,000	5,328	24,828	0	(2044)
Federal-Aid	22,517	172	172	450	450	450	7,200	9,000	4,795	22,345	0	
Special	2,483	0	0	50	50	50	800	1,000	533	2,483	0	
Other	0	0	0	0	0	0	0	0	0	0	0	

STIP REFERENCE #AW0735 12/1/2024

PROJECT ID ROUTE NUMBER		PROJECT NAME	TOTAL PRO COS		STATUS
<u>ridge Replace</u>	ment/Rehabilitation				
AZ2221	-	CLEANING AND PAINTING OF BRIDGES 2200301, 2200302, 2204500, 2301300, 2303100, AND 2303300	\$	4,352	Completed
AZ2561	-	AREAWIDE BRIDGE INSPECTION	\$	5,655	Completed
XX163T	-	PRESERVATION AND MINOR REHAB OF FIXED BRIDGES, CULVERTS, AND RETAINING WALLS	\$	16,114	Completed
XX163U	-	PRESERVATION AND MINOR REHAB OF MOVABLE AND FIXED BRIDGES, CULVERTS, AND RETAINING WALLS	\$	15,528	Completed
XX163V	-	PRESERVATION AND MINOR REHAB OF FIXED BRIDGES, CULVERTS, AND RETAINING WALLS IN DISTRICT 6	\$	5,257	Completed
XX163W	-	PRESERVATION AND MINOR REHAB OF FIXED BRIDGES, CULVERTS, AND RETAINING WALLS	\$	16,428	Completed
XX163Z	-	PRESERVATION AND MINOR REHAB OF FIXED BRIDGES, CULVERTS, AND RETAINING WALLS IN DISTRICT 6	\$	6,624	Completed
XB1631	-	CLEANING AND PAINTING OF BRIDGE NOS. 601400, 1612100, 1614201, 1614202, AND 1614700	\$	2,958	FY 2025
XB1632	-	CLEANING AND PAINTING OF BRIDGE NOS. 0112800, 0113000, 0113300,	\$	2,717	FY 2025
XB1633	-	0113800, AND 0114400 CLEANING AND PAINTING OF BRIDGE NOS. 0301300, 1202500, 1202600, 1202800, 1202200, 1204200, 1206800, AND 1207700	\$	4,378	FY 2025
XB1634	-	1202800, 1203200, 1204300, 1206800, AND 1207700 CLEANING AND PAINTING OF BRIDGE NOS. 1012200, 1012903, 1012904, 1012002, 1012004, AND 1018400	\$	3,089	FY 2025
XB1635	-	1013003, 1013004, AND 1018400 CLEANING AND PAINTING OF BRIDGE NOS. 0300700, 0312400, 0312805, 0240906, 0240902, 0240904, AND 0227600	\$	2,603	FY 2025
XB1636	-	0312806, 0312903, 0312904, AND 0337600 CLEANING AND PAINTING OF BRIDGE NOS. 0701803, 0701804, 0702800, 0702500, AND 0704500	\$	4,733	FY 2025
AZ2571	_	0703500, AND 0704500 BRIDGE INSPECTION AT VARIOUS LOCATIONS STATEWIDE	¢	5,836	Under Construction
XX163X	-	PRESERVATION AND MINOR REHAB OF MOVABLE & FIXED BRIDGES, CULVERTS, & RETAINING WALLS	\$ \$	25,003	Under Construction
XX163Y	-	PRESERVATION AND MINOR REHAB OF MOVABLE & FIXED BRIDGES, CULVERTS, & RETAINING WALLS	\$	21,278	Under Construction
XX1871	-	BRIDGE REHABILITATION AT VARIOUS LOCATIONS IN ALLEGANY, GARRETT, AND WASHINGTON COUNTIES	\$	6,565	Under Construction
.H.A.R.T. Proje	ects				
AT6204	-	STATEWIDE CHART DMS DEPLOYMENT - PHASE 5	\$	5,797	Completed
AT6205	-	STATEWIDE CHART DMS DEPLOYMENT - PHASE 6	\$	5,688	Completed
AZ0401	-	INSTALL ITS AND CVS DEVICES ON HOWARD, ANNE ARUNDEL, AND BALTIMORE COUNTIES	\$	7,830	Completed
AZ3501	US50	IMPROVEMENTS FROM BAY BRIDGE TO OCEAN CITY	\$	14,919	FY 2026

PROJECT ID	ROUTE NUMBER	PROJECT NAME	TOTAL PROG COST		STATUS
vironmental	Preservation				
AX4472	-	LANDSCAPE INSTALLATION AND ESTABLISHMENT AT VARIOUS LOCATIONS IN DISTRICT 3	\$	418	Completed
AZ0715	-	LANDSCAPE INSTALLATION AND ESTABLISHMENT AT VARIOUS LOCATIONS IN MONTGOMERY AND PRINCE GEORGE'S COUNTIES	\$	501	Completed
AT3132	-	LANDSCAPE INSTALLATION AND ESTABLISHMENT AT VARIOUS LOCATIONS IN KENT, QUEEN ANNE'S, AND TALBOT COUNTIES	\$	425	Under Construction
AZ0791	-	LANDSCAPE INSTALLATION AND ESTABLISHMENT AT VARIOUS LOCATIONS IN ALLEGANY AND WASHINGTON COUNTIES	\$	152	Under Construction
XX3683	-	LANDSCAPE AT VARIOUS LOCATIONS IN MONTGOMERY AND PRINCE GEORGE'S COUNTY	\$	446	Under Construction
XX3687	-	LANDSCAPE INSTALLATION AND ESTABLISHMENT AT VARIOUS LOCATIONS IN CARROLL, FREDERICK, AND HOWARD COUNTIES	\$	308	Under Construction
<u>ise Barriers</u>					
AX685A	-	NOISE BARRIER PROGRAM ENGINEERING AND ASSET MANAGEMENT FOR FY 25 STATEWIDE	\$	2,179	FY 2025
XB5211	-	NOISE ABATEMENT REHABILITATION AT VARIOUS LOCATIONS STATEWIDE	\$	2,586	FY 2025
surface/Reha	<u>abilitate</u>				
AZ2271	IS68	NATIONAL FREEWAY - SAFETY AND RESURFACING IMPROVEMENTS WEST OF MD 546 IN GARRETT COUNTY TO EAST OF ALLEGANY COUNTY LINE	\$	3,908	Completed
XX127A	-	PATCHING AT VARIOUS LOCATIONS IN CARROLL AND FREDERICK COUNTY	\$	3,505	Completed
XX1385	-	PATCHING AT VARIOUS LOCATIONS IN CALVERT, CHARLES, AND ST. MARY'S COUNTIES	\$	1,016	Completed
XX2323	-	SIDEWALK UPGRADES FOR ADA COMPLIANCE AT VARIOUS LOCATIONS IN DORCHESTER, SOMERSET, WICOMICO, AND WORCESTER COUNTIES	\$	738	Completed
XX2331	-	PAVEMENT MARKING AT VARIOUS LOCATIONS IN DORCHESTER, SOMERSET, WICOMICO, AND WORCESTER COUNTIES	\$	1,114	Completed
XX3864	-	SAFETY AND RESURFACING IMPROVEMENTS AT VARIOUS LOCATIONS ON NHS IN BALTIMORE AND HARFORD COUNTIES	\$	14,450	Completed
		SURFACE TREATMENT AT VARIOUS LOCATIONS IN MONTGOMERY AND	\$	3,351	Completed
XY229G	-				
XY229G XY229J	-	PRINCE GEORGE'S COUNTIES SURFACE TREATMENT AT VARIOUS LOCATIONS IN MONTGOMERY AND PRINCE GEORGE'S COUNTIES	\$	5,437	Completed

PROJECT ID ROUTE NUMBER		PROJECT NAME	TOTAL PROG COS		STATUS
esurface/Reha	<u>abilitate</u>				
XY237G	-	GUARDRAIL IMPROVEMENTS AT VARIOUS LOCATIONS IN CARROLL, FREDERICK, AND HOWARD COUNTIES	\$	4,598	Completed
XY244J	-	JOINT SEALING AT VARIOUS LOCATIONS IN CALVERT, CHARLES, AND ST. MARY'S COUNTIES	\$	916	Completed
XY245K	-	TRAFFIC BARRIER UPGRADES AT VARIOUS LOCATIONS IN ALLEGANY, GARRETT, AND WASHINGTON COUNTIES	\$	2,840	Completed
XY247B	-	TRAFFIC BARRIER UPGRADES AT VARIOUS LOCATIONS IN DORCHESTER, SOMERSET, WICOMICO, AND WORCESTER COUNTIES	\$	963	Completed
XY2508	-	PAVEMENT MARKING AT VARIOUS LOCATIONS IN ALLEGANY AND GARRETT COUNTIES	\$	3,725	Completed
XY250B	-	PAVEMENT MARKING AT VARIOUS LOCATIONS IN BALTIMORE AND HARFORD COUNTIES	\$	2,298	Completed
XY250K	-	PAVEMENT MARKING AT VARIOUS LOCATIONS IN ANNE ARUNDEL, CALVERT,	\$	1,146	Completed
XY251C	-	CHARLES, AND ST. MARY'S COUNTIES PAVEMENT MARKING AT VARIOUS LOCATIONS IN BALTIMORE AND HARFORD	\$	1,164	Completed
XB244N	-	COUNTIES SURFACE TREATMENTS AT VARIOUS LOCATIONS IN CARROLL AND	\$	2,030	FY 2025
XQ2293	-	FREDERICK COUNTIES JOINT SEALING AT VARIOUS LOCATIONS IN MONTGOMERY AND PRINCE	\$	2,391	FY 2025
XQ2466	-	GEORGE'S COUNTIES JOINT SEALING AT VARIOUS LOCATIONS IN ALLEGANY, GARRETT, AND	\$	1,087	FY 2025
XQ246B	-	WASHINGTON COUNTIES SIDEWALK IMPROVEMENTS AT VARIOUS LOCATIONS IN MONTGOMERY AND	\$	2,534	FY 2025
XQ2505		PRINCE GEORGE'S COUNTIES PAVEMENT MARKINGS AT VARIOUS LOCATIONS IN ANNE ARUNDEL,	\$	1,525	FY 2025
XQ2543	-	CALVERT, CHARLES, AND ST. MARY'S COUNTIES PAVEMENT MARKINGS AT VARIOUS LOCATIONS IN MONTGOMERY AND	\$	1,718	FY 2025
XQ2601	-	PRINCE GEORGE'S COUNTIES PATCHING AT VARIOUS LOCATIONS IN DORCHESTER, SOMERSET,	\$	2,628	FY 2025
XQ3261	-	WICOMICO, AND WORCESTER COUNTIES SAFETY AND RESURFACING IMPROVEMENTS AT VARIOUS LOCATIONS ON	\$	8,377	FY 2025
XQ5383	-	NHS IN BALTIMORE AND HARFORD COUNTIES SURFACE TREATMENTS AT VARIOUS LOCATIONS IN PRINCE GEORGE'S AND	\$	4,758	FY 2025
XQ249H	-	MONTGOMERY COUNTIES SURFACE TREATMENTS AT VARIOUS LOCATIONS IN BALTIMORE AND	\$	2,757	FY 2026
XB1371		HARFORD COUNTIES SURFACE TREATMENTS AT VARIOUS LOCATIONS STATEWIDE	\$	1,102	Under Construction
XB1891	-	SURFACE TREATMENTS AT VARIOUS LOCATIONS STATEWIDE	\$	1,829	Under Construction
XB237L	-	SURFACE TREATMENTS AT VARIOUS LOCATIONS IN MONTGOMERY AND PRINCE GEORGE'S COUNTIES	\$	6,150	Under Construction

PROJECT ID ROUTE NUMBER		PROJECT NAME	TOTAL PROC COS		STATUS
surface/Reha	<u>abilitate</u>				
XB5076	-	SLOPE PROTECTION AT VARIOUS LOCATIONS IN ALLEGANY AND GARRETT COUNTIES	\$	4,756	Under Construction
XB5383	-	SURFACE TREATMENT AT VARIOUS LOCATIONS IN MONTGOMERY AND PRINCE GEORGE'S COUNTY	\$	7,169	Under Construction
XQ1371	-	SURFACE TREATMENT OF ROADWAYS AT VARIOUS LOCATIONS STATEWIDE	\$	2,046	Under Construction
XQ1891	-	SURFACE TREATMENTS AT VARIOUS LOCATIONS STATEWIDE	\$	2,180	Under Construction
XQ237K	-	GUARDRAIL IMPROVEMENTS AT VARIOUS LOCATIONS IN MONTGOMERY AND PRINCE GEORGE'S COUNTIES	\$	6,296	Under Construction
XQ244K	-	JOINT SEALING AT VARIOUS LOCATIONS IN BALTIMORE AND HARFORD COUNTIES	\$	1,158	Under Construction
XQ244L	-	JOINT AND CRACK SEALING AT VARIOUS LOCATIONS IN CALVERT, CHARLES, AND ST. MARY'S COUNTIES	\$	854	Under Construction
XQ250M	-	PAVEMENT MARKINGS AT VARIOUS LOCATIONS IN BALTIMORE AND HARFORD COUNTIES	\$	3,652	Under Constructio
XQ251Q	-	PAVEMENT MARKINGS AT VARIOUS LOCATIONS IN CARROLL, FREDERICK, AND HOWARD COUNTIES	\$	2,330	Under Constructio
XQ3251	-	SAFETY AND RESURFACING IMPROVEMENTS AT VARIOUS LOCATIONS ON IS ROUTES IN BALTIMORE COUNTY	\$	9,045	Under Constructio
XQ3422	-	JOINT SEALING AT VARIOUS LOCATIONS IN CECIL, KENT, QUEEN ANNE'S, CAROLINE, AND TALBOT COUNTIES	\$	2,759	Under Constructio
XQ412K	-	ASPHALT PATCHING ON BRIDGE APPROACHES AT VARIOUS LOCATIONS IN CALVERT, CHARLES, AND ST. MARY'S COUNTIES	\$	997	Under Construction
XX1325	-	SIDEWALK UPGRADES FOR ADA COMPLIANCE AT VARIOUS LOCATIONS IN ANNE ARUNDEL, CALVERT, CHARLES, AND ST. MARY'S COUNTIES	\$	1,665	Under Constructio
XX153B	-	PATCHING AT VARIOUS LOCATIONS IN KENT, CAROLINE, QUEEN ANNE'S, AND TALBOT COUNTIES	\$	5,296	Under Construction
XX179C	-	SURFACE TREATMENT AT VARIOUS LOCATIONS IN ANNE ARUNDEL, CALVERT, CHARLES, AND ST. MARY'S COUNTIES	\$	4,089	Under Construction
XX1935	-	PAVEMENT MARKING AT VARIOUS LOCATIONS IN ANNE ARUNDEL, CALVERT, CHARLES, AND ST. MARY'S COUNTIES	\$	1,784	Under Construction
XX2324	-	SIDEWALK UPGRADES FOR ADA COMPLIANCE AT VARIOUS LOCATIONS IN DORCHESTER, SOMERSET, WICOMICO, AND WORCESTER COUNTIES	\$	1,375	Under Construction
XX2338	-	PAVEMENT MARKING VARIOUS LOCATIONS IN DORCHESTER, SOMERSET, WICOMICO AND WORCESTER COUNTIES	\$	2,153	Under Construction
XX2529	-	PAVEMENT MARKING VARIOUS LOCATIONS IN CECIL, CAROLINE, KENT, QUEEN ANNE'S, AND TALBOT COUNTIES	\$	7,087	Under Construction
XX3764	-	SAFETY AND RESURFACING IMPROVEMENTS AT VARIOUS LOCATIONS ON NHS IN BALTIMORE AND HARFORD COUNTIES	\$	12,619	Under Construction
XX386B	-	SAFETY AND RESURFACING IMPROVEMENTS AT VARIOUS LOCATIONS ON INTERSTATE ROUTES IN BALTIMORE AND HARFORD COUNTIES	\$	13,439	Under Constructio

PROJECT ROUTE NUMBER		PROJECT NAME	TOTAL PROG COST		STATUS
esurface/Reha	<u>abilitate</u>				
XY229N	-	SURFACE TREATMENT AT VARIOUS LOCATIONS IN MONTGOMERY AND PRINCE GEORGE'S COUNTIES	\$	2,815	Under Construction
XY237F	-	GUARDRAIL IMPROVEMENTS AT VARIOUS LOCATIONS IN MONTGOMERY AND PRINCE GEORGE'S COUNTIES	\$	2,777	Under Construction
XY241U	-	JOINT SEALING AT VARIOUS LOCATIONS IN CARROLL, FREDERICK, AND HOWARD COUNTIES	\$	2,509	Under Construction
XY244F	-	MICRO-SURFACE TREATMENT AT VARIOUS LOCATIONS IN CARROLL, FREDERICK, AND HOWARD COUNTIES	\$	3,991	Under Construction
XY245F	-	GUARDRAIL IMPROVEMENTS AT VARIOUS LOCATIONS IN BALTIMORE AND HARFORD COUNTIES	\$	8,137	Under Construction
XY2464	-	SIDEWALK IMPROVEMENTS AT VARIOUS LOCATIONS IN BALTIMORE AND HARFORD COUNTIES	\$	3,260	Under Construction
XY246S	-	CRACK SEALING AND ASPHALT MASTIC REPAIRS AT VARIOUS LOCATIONS IN ALLEGANY, GARRETT, AND WASHINGTON COUNTIES	\$	1,792	Under Construction
XY247C	-	GUARDRAIL IMPROVEMENTS AT VARIOUS LOCATIONS IN CAROLINE, CECIL, KENT, QUEEN ANNE'S, AND TALBOT COUNTIES	\$	751	Under Constructio
XY250G	-	PAVEMENT MARKING AT VARIOUS LOCATIONS IN CECIL, CAROLINE, KENT, QUEEN ANNE'S, AND TALBOT COUNTIES	\$	1,304	Under Constructio
XY250L	-	PAVEMENT MARKING AT VARIOUS LOCATIONS IN MONTGOMERY AND PRINCE GEORGE'S COUNTIES	\$	2,008	Under Constructio
XY251M	-	PAVEMENT MARKING AT VARIOUS LOCATIONS IN CARROLL, FREDERICK, AND HOWARD COUNTIES	\$	2,581	Under Construction
XY254A	-	CORRIDOR LINE STRIPING AT VARIOUS LOCATIONS IN MONTGOMERY AND PRINCE GEORGE'S COUNTIES	\$	3,124	Under Constructio
XY2551	-	GUARDRAIL IMPROVEMENTS AT VARIOUS LOCATIONS IN DORCHESTER, SOMERSET, WICOMICO, AND WORCESTER COUNTIES	\$	1,819	Under Construction
XY2601	-	PATCHING AT VARIOUS LOCATIONS IN DORCHESTER, SOMERSET, WICOMICO, AND WORCESTER COUNTIES	\$	2,764	Under Construction
XY3419	-	JOINT SEALING AT VARIOUS LOCATIONS IN CAROLINE, CECIL, KENT, QUEEN ANNE'S, AND TALBOT COUNTIES	\$	1,299	Under Construction
afety/Spot Imp	provement				
XX1851	-	DRAINAGE IMPROVEMENTS AT VARIOUS LOCATIONS IN AA, CA, CH, MO, PG, & SM COUNTIES	\$	4,118	Completed
XX1911	-	PAVEMENT MARKING AT VARIOUS LOCATIONS IN DORCHESTER, SOMERSET, WICOMICO AND, WORCESTER COUNTIES	\$	721	Completed
XB1676	-	DRAINAGE IMPROVEMENTS AT VARIOUS LOCATIONS IN ALLEGANY, GARRETT, AND WASHINGTON COUNTIES	\$	2,630	FY 2025
XB228D	-	INSTALLATION OF RAISED PAVEMENT MARKERS AT VARIOUS LOCATIONS IN ALLEGANY, GARRETT, AND WASHINGTON COUNTIES	\$	1,135	FY 2025

PROJECT ID ROUTE NUMBER		PROJECT NAME	TOTAL PROG COS	STATUS		
afety/Spot Imp	provement					
XQ1935	-	INSTALLATION OF RAISED PAVEMENT MARKERS AT VARIOUS LOCATIONS IN ANNE ARUNDEL, CALVERT, CHARLES, AND ST. MARY'S COUNTIES	\$	1,020	FY 2025	
XQ2283	-	INSTALLATION OF RAISED PAVEMENT MARKERS AT VARIOUS LOCATIONS IN PRINCE GEORGE'S AND MONTGOMERY COUNTIES	\$	2,391	FY 2025	
XQ5361	-	GUARDRAIL IMPROVEMENTS AT VARIOUS LOCATIONS IN DORCHESTER, SOMERSET, WICOMICO, AND WORCESTER COUNTIES	\$	3,525	FY 2025	
AW4652	-	DRAINAGE IMPROVEMENTS AT VARIOUS LOCATIONS IN CAROLINE, CECIL, KENT, QUEEN ANNE'S, AND TALBOT COUNTIES	\$	3,875	Under Construction	
AX7662	-	DRAINAGE IMPROVEMENTS AT VARIOUS LOCATIONS IN CARROLL, FREDERICK, AND HOWARD COUNTIES	\$	9,263	Under Construction	
XB1825	-	DRAINAGE IMPROVEMENTS AT VARIOUS LOCATIONS IN ANNE ARUNDEL AND CALVERT COUNTIES	\$	2,513	Under Construction	
XB235H	-	DRAINAGE IMPROVEMENTS AT VARIOUS LOCATIONS IN ALLEGANY AND GARRETT COUNTIES	\$	1,278	Under Construction	
XQ371G	-	TRAFFIC BARRIER UPGRADES AT VARIOUS LOCATIONS IN CARROLL, FREDERICK, AND HOWARD COUNTIES	\$	6,139	Under Construction	
XX1334	-	AREAWIDE SAFETY AND OPERATIONS IMPROVEMENTS FOR LOCATIONS IN BALTIMORE AND HARFORD COUNTIES	\$	7,891	Under Construction	
XX1674	-	DRAINAGE IMPROVEMENTS AT VARIOUS LOCATIONS IN DORCHESTER, SOMERSET, WICOMICO, AND WORCESTER COUNTIES	\$	4,580	Under Construction	
XX1861	-	DRAINAGE IMPROVEMENTS AT VARIOUS LOCATIONS IN BALTIMORE, CARROLL, FREDERICK, HARFORD, AND HOWARD COUNTIES	\$	4,041	Under Construction	
XX1924	-	SAFETY AND OPERATIONAL IMPROVEMENTS AT VARIOUS LOCATIONS IN BALTIMORE AND HARFORD COUNTIES	\$	7,929	Under Construction	
XX2283	-	INSTALLATION OF RAISED PAVEMENT MARKERS AT VARIOUS LOCATIONS IN MONTGOMERY AND PRINCE GEORGE'S COUNTIES	\$	4,607	Under Construction	
XX228K	-	INSTALLATION OF RAISED PAVEMENT MARKERS AT VARIOUS LOCATIONS IN ANNE ARUNDEL, CALVERT, CHARLES, & ST. MARY'S COUNTY	\$	1,245	Under Construction	
XX228M	-	INSTALLATION OF RAISED PAVEMENT MARKERS AT VARIOUS LOCATIONS IN CARROLL, FREDERICK, & HOWARD COUNTIES	\$	2,588	Under Construction	
XX228P	-	INSTALLATION OF RAISED PAVEMENT MARKERS AT VARIOUS LOCATIONS	\$	988	Under Construction	
XX2293	-	GEOMETRIC IMPROVEMENTS AT VARIOUS LOCATIONS IN MONTGOMERY AND PRINCE GEORGE'S COUNTIES	\$	6,422	Under Construction	
XX229A	-	GEOMETRIC IMPROVEMENTS AT VARIOUS LOCATIONS IN MONTGOMERY AND PRINCE GEORGE'S COUNTIES	\$	16,338	Under Construction	
XX2342	-	INSTALLATION OF RAISED PAVEMENT MARKERS AT VARIOUS LOCATIONS IN CAROLINE, CECIL, KENT, QUEEN ANNE'S, & TALBOT COUNTIES	\$	2,040	Under Constructio	

PROJECT ID	ROUTE NUMBER	PROJECT NAME	TOTAL PROG COS		STATUS	
afety/Spot Imp	provement					
XX2345	-	INSTALLATION OF RUMBLE STRIPS AT VARIOUS LOCATIONS IN ANNE ARUNDEL, CALVERT, CHARLES, & ST. MARY'S COUNTIES	\$	407	Under Constructior	
XX2367	-	TRAFFIC BARRIER UPGRADES AT VARIOUS LOCATIONS IN CARROLL, FREDERICK, & HOWARD COUNTIES	\$	2,105	Under Constructior	
XX2411	-	DRAINAGE IMPROVEMENT AT VARIOUS LOCATIONS IN DO, SO, WI, WO, CO, CE, KE, QA, & TA COUNTIES	\$	5,834	Under Construction	
XX3674	-	ADA SIDEWALK UPGRADES IN BALTIMORE AND HARFORD COUNTIES	\$	3,516	Under Construction	
XX3691	-	INSTALLATION OF RAISED PAVEMENT MARKERS AT VARIOUS LOCATIONS IN DORCHESTER, SOMERSET, WICOMICO, & WORCESTER COUNTIES	\$	3,245	Under Constructior	
XX3717	-	TRAFFIC BARRIER UPGRADES AT VARIOUS LOCATIONS IN CARROLL, FREDERICK, & HOWARD COUNTIES	\$	5,482	Under Construction	
XX536C	-	TRAFFIC BARRIER UPGRADES AT VARIOUS LOCATIONS IN ANNE ARUNDEL, CALVERT, CHARLES, & ST. MARY'S COUNTIES	\$	2,910	Under Construction	
XX668G	-	INSTALLATION OF RUMBLE STRIPS AT VARIOUS LOCATIONS BALTIMORE AND HARFORD COUNTIES	\$	359	Under Construction	
XY245P	-	TRAFFIC BARRIER UPGRADES AT VARIOUS LOCATIONS IN ALLEGANY, GARRETT, & WASHINGTON COUNTIES	\$	3,852	Under Construction	
XY253B	-	TRAFFIC BARRIER UPGRADES AT VARIOUS LOCATIONS IN BALTIMORE AND HARFORD COUNTIES	\$	7,038	Under Construction	
<u>dewalks</u>						
XQ2321	-	SIDEWALK IMPROVEMENTS AT VARIOUS LOCATIONS IN DORCHESTER, SOMERSET, WICOMICO, AND WORCESTER COUNTIES	\$	925	FY 2025	
XY233T	-	SIDEWALK UPGRADES FOR ADA COMPLIANCE AT VARIOUS LOCATIONS IN CARROLL, FREDERICK, & HOWARD COUNTIES	\$	4,483	Under Constructior	
raffic Manage	<u>ment</u>					
XX1423	-	SIGNALIZATION AT VARIOUS LOCATIONS IN MONTGOMERY AND PRINCE GEORGE'S COUNTIES	\$	9,570	Completed	
XX1424	-	SIGNALIZATION AT VARIOUS LOCATIONS IN BALTIMORE AND HARFORD COUNTIES	\$	7,224	Completed	
XX1426	-	SIGNALIZATION AT VARIOUS LOCATIONS IN AL, GA, WA, CL, FR, & HO COUNTIES	\$	7,147	Completed	
XX142A	-	SIGNALIZATION AT VARIOUS LOCATIONS STATEWIDE	\$	8,632	Completed	
XX1451	-	LIGHTING MODIFICATIONS AT VARIOUS LOCATIONS IN AL, GA, WA, CL, FR, & HO COUNTIES	\$	5,271	Completed	
XX6602	-	LIGHTING MODIFICATIONS AT VARIOUS LOCATIONS IN DO, SO, WI, WO, CO, CE, KE, QA, TA, BA, & HA COUNTIES	\$	2,219	Completed	

PROJECT ID	ROUTE NUMBER	PROJECT NAME	TOTAL PROGRAMMED COST		STATUS
Traffic Management					
AXSPR1	-	MORGAN STATE UNIVERSITY SMARTER CENTER	\$	800	FY 2025
XQ1692	-	SIGNALIZATION AT VARIOUS LOCATIONS IN CE, CO, DO, KE, QA, SO, TA, WI, AND WO COUNTIES	\$	8,458	Under Construction
XQ1901	-	LIGHTING MODIFICATIONS AT VARIOUS LOCATIONS IN DO, SO, WI, WO, CO, CE, KE, QA, TA, BA, AND HA COUNTIES	\$	4,178	Under Construction
XX1422	-	SIGNALIZATION AT VARIOUS LOCATIONS IN DO, SO, WI, WO, CO, CE, KE, QA, & TA COUNTIES	\$	6,132	Under Constructior
XX1425	-	SIGNALIZATION AT VARIOUS LOCATIONS IN ANNE ARUNDEL, CALVERT, CHARLES, & ST. MARY'S COUNTIES	\$	8,750	Under Construction
XX1841	-	SIGNALIZATION AT VARIOUS LOCATIONS STATEWIDE	\$	10,968	Under Construction
XX1842	-	SIGNALIZATION AT VARIOUS LOCATIONS IN ALLEGANY, CARROLL, FREDERICK, GARRETT, HOWARD, WASHINGTON COUNTIES	\$	8,407	Under Construction
XX1941	-	SIGNING MODIFICATIONS AT VARIOUS LOCATIONS IN CE, CO, KE, QA, TA, DO, SO, WI, & WO COUNTIES	\$	10,573	Under Construction
XX3881	-	SIGNING MODIFICATIONS AT VARIOUS LOCATIONS IN MO, PG, BA, HA, AA, CA, CH, & SM COUNTIES	\$	14,203	Under Construction
XX4541	-	SIGNING MODIFICATIONS AT VARIOUS LOCATIONS IN ALLEGANY, GARRETT, WASHINGTON, CARROLL, FREDERICK, & HOWARD COUNTIES	\$	12,725	Under Construction
XY1722	-	LIGHTING MODIFICATIONS AT VARIOUS LOCATIONS IN MO, PG, AL, GA, WA, CL, FR, & HO COUNTIES	\$	5,166	Under Construction
XY1813	-	SIGNALIZATION AT VARIOUS LOCATIONS IN MONTGOMERY AND PRINCE GEORGE'S COUNTIES	\$	8,514	Under Construction
XY1814	-	SIGNALIZATION AT VARIOUS LOCATIONS IN BALTIMORE AND HARFORD COUNTIES	\$	9,542	Under Construction
XY1851	-	SIGNING MODIFICATIONS AT VARIOUS LOCATIONS IN MO, PG, BA, HA, AA, CA, CH, & SM COUNTIES	\$	8,683	Under Construction
ransportation	Alternatives Program	<u>.</u>			
AZ3251	-	WESTERN REGION STATE TRAIL MAINTENANCE PROGRAM	\$	154	Under Construction