



WASHINGTON COUNTY

PENNSYLVAN	NIA	70
68		68
	Cieek Poad	
0 0.25 mi 144		522
N 0 0.25 mi 144	7	144

X Enhance Safety and Security
Deliver System Quality

Serve Communities and Support the Economy
Promote Environmental Stewardship

EXPLANATION: The existing bridges, built in 1978, are nearing the end of their useful service life and are currently rated fair.

PROJECT: I-68, National Freeway

DESCRIPTION: Replacement of Bridge Nos. 2107603 and 2107604 on I-68 over Creek Road.

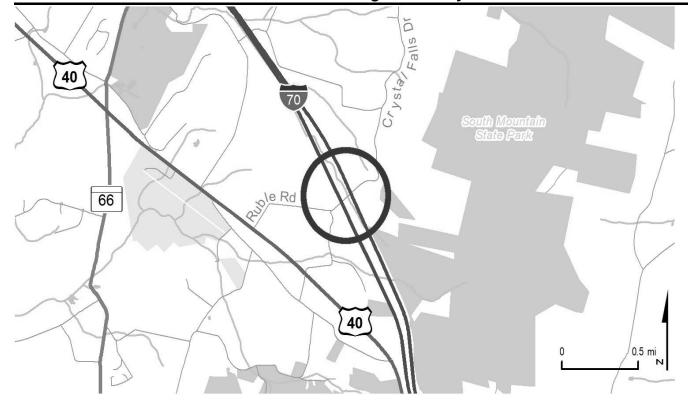
<u>PURPOSE & NEED SUMMARY STATEMENT:</u> The purpose of this project is to replace the deteriorated bridges to keep the roadway safe and open to traffic. Replacing the bridges before they become poor rated will prevent additional disruptions to this heavily traveled roadway.

SMART GROWTH STATUS:	Project Not Location	Specific X	X Not Subject to PFA La				
Project Inside PFA Project Outside PFA PFA Status Yet to Be Det	termined	Grandfathere Exception Wil Exception Gra	l Be Required				

STATUS: Construction underway.

SIGNIFICANT CHANGE FROM FY 2024 - 29 CTP: None.

<u>POTENTI/</u>	AL FUNDING S	OURCE:		X SPECIAL		X FEDER	AL	GENERAL	OTHER			<u>Classification</u>	<u>ı:</u>
	TOTAL											STATE - Prin	cipal Arterial
PHASE	ESTIMATED	EXPENDED	EXPENDED	CURRENT	BUDGET	PROJ	ECTED CAS	H REQUIREN	MENTS	SIX	BALANCE	FEDERAL - In	terstate
	COST	THRU	IN	YEAR	YEAR	FOR PLANNING PURPOSES ONLY			YEAR	то	STATE SYSTI	<u>EM:</u> Primary	
	(\$000)	2024	2024	2025	2026	2027	2028	2029	2030	TOTAL	COMPLETE	Estimated An	nual Average Daily Traffic (vehicles per
Planning	0	0	0	0	0	0	0	0	0	0	0	<u>day)</u>	
Engineering	1,705	1,705	16	0	0	0	0	0	0	0	0	CURRENT	21,400
Right-of-way	0	0	0	0	0	0	0	0	0	0	0	(2024)	
Utilities	0	0	0	0	0	0	0	0	0	0	0		
Construction	16,911	5,882	5,881	9,079	1,950	0	0	0	0	11,029	0	PROJECTED	25,700
Total	18,616	7,587	5,897	9,079	1,950	0	0	0	0	11,029	0	(2044)	
Federal-Aid	18,043	7,097	5,857	9,012	1,934	0	0	0	0	10,946	0		
Special	573	490	40	67	16	0	0	0	0	83	0		
Other	0	0	0	0	0	0	0	0	0	0	0		



EXPLANATION: The existing bridges, built in 1968, are nearing the end of their useful service lives and are rated in fair condition. There have been numerous deck patches which could compromise this type of **STATUS**: Construction underway. bridge over time.

Serve Communities and Support the Economy

Promote Environmental Stewardship

DESCRIPTION: Replacement of Bridge Nos. 2113503 and 2113504 on I-70 over Crystal Falls Drive.

PURPOSE & NEED SUMMARY STATEMENT: The purpose of this project is to replace the deteriorated bridges to keep the roadway safe and open to traffic. Replacing the bridges before they become poor rated will prevent additional disruptions to this heavily traveled roadway.

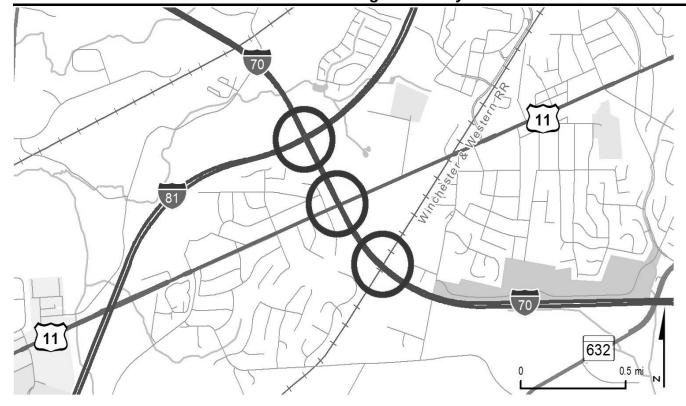
SMART GROWTH STATUS:	Project Not Location	n Specific	X Not Subject	to PFA Lav
Project Inside PFA Project Outside PFA PFA Status Yet to Be Del	termined	→ '	thered on Will Be Required on Granted	

SIGNIFICANT CHANGE FROM FY 2024 - 29 CTP: None.

POTENTIA	AL FUNDING S	SOURCE:		X SPECIAL		X FEDER	AL	GENERAL	OTHER			Classification	<u>ı:</u>
	TOTAL											STATE - Prince	cipal Arterial
PHASE	ESTIMATED	EXPENDED	EXPENDED	CURRENT	BUDGET	PROJ	ECTED CAS	H REQUIRE	MENTS	SIX	BALANCE	FEDERAL - In	terstate
	COST	THRU	IN	YEAR	YEAR	FOR PLANNING PURPOSES ONLY			YEAR	то	STATE SYSTE	<u>EM:</u> Primary	
	(\$000)	2024	2024	2025	2026	2027	2028	2029	2030	TOTAL	COMPLETE		nual Average Daily Traffic (vehicles per
Planning	0	0	0	0	0	0	0	0	0	0	0	<u>day)</u>	
Engineering	1,751	1,746	4	5	0	0	0	0	0	5	0	CURRENT	73,700
Right-of-way	0	0	0	0	0	0	0	0	0	0	0	(2024)	
Utilities	0	0	0	0	0	0	0	0	0	0	0		
Construction	21,914	15,627	7,083	6,287	0	0	0	0	0	6,287	0	PROJECTED	87,300
Total	23,665	17,373	7,087	6,292	0	0	0	0	0	6,292	0	(2044)	
Federal-Aid	22,172	15,913	7,044	6,259	0	0	0	0	0	6,259	0		
Special	1,493	1,460	43	33	0	0	0	0	0	33	0		
Other	0	0	0	0	0	0	0	0	0	0	0		

Enhance Safety and Security

Deliver System Quality



X	Enhance Safety and Security Deliver System Quality
X	Deliver System Quality

Serve Communities and Support the Economy **Promote Environmental Stewardship**

EXPLANATION: The existing bridges, built in 1965-1968, are nearing the end of their useful service lives, and the bridges over US 11 are rated poor based on deck condition.

PROJECT: I-70, Eisenhower Memorial Highway

DESCRIPTION: Deck replacement and rehabilitation of Bridge Nos. 2107303 and 2114100 on I-70 over I-81 and Bridge Nos. 2111303 and 2111304 on I-70 over Norfolk Southern Railroad. Replacement of Bridge Nos. 2111203 and 2111204 on I-70 over US 11.

PURPOSE & NEED SUMMARY STATEMENT: The purpose of this project is to rehabilitate and/or replace the fair and poor rated bridges to keep the roadway safe and open to traffic. Replacing and rehabilitating these bridges will create additional width for mainline traffic during construction and allow for the extension of ramps to and from I-81, improving I-70 operations and safety.

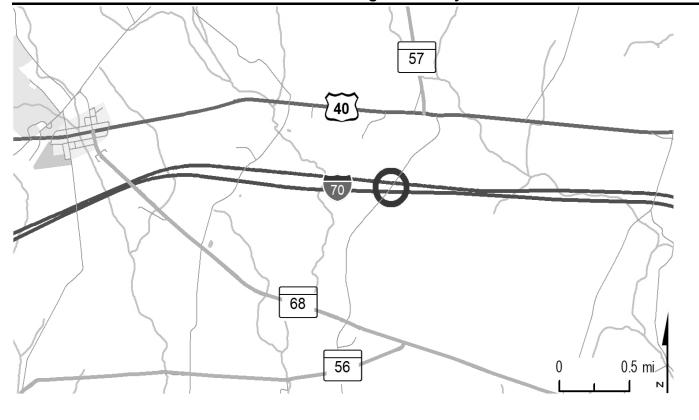
<u>SM</u>	IART GROWTH STATUS:	Project Not	Location S	Specific	Not Subject to	PFA Lav
X	Project Inside PFA			Grandfa		
	Project Outside PFA——			Exception	on Will Be Required	
	PFA Status Yet to Be Det	ermined		Exception	on Granted	

STATUS: Construction underway.

SIGNIFICANT CHANGE FROM FY 2024 - 29 CTP: The cost increase of \$8.1 million is due to an unfavorable bid on the construction contract.

POTENTIA	AL FUNDING S	SOURCE:		X SPECIAL	-	X FEDER	AL	GENERAL	OTHER			Classification	<u>ı:</u>
PHASE	TOTAL ESTIMATED COST	EXPENDED THRU	EXPENDED IN	CURRENT YEAR	BUDGET YEAR			SH REQUIREN PURPOSES (SIX YEAR	BALANCE TO	STATE - Prin FEDERAL - In STATE SYSTI	terstate
	(\$000)	2024	2024	2025	2026	2027	2028	2029	2030	TOTAL	COMPLETE	Estimated An	nual Average D
Planning	0	0	0	0	0	0	0	0	0	0	0	<u>day)</u>	
Engineering	2,630	2,627	474	3	0	0	0	0	0	3	0	CURRENT	67,600
Right-of-way	207	207	4	0	0	0	0	0	0	0	0	(2024)	
Utilities	1,140	1,140	1,140	0	0	0	0	0	0	0	0		
Construction	57,940	2,526	2,526	12,772	18,674	15,396	8,572	0	0	55,414	0	PROJECTED	87,200
Total	61,917	6,500	4,144	12,775	18,674	15,396	8,572	0	0	55,417	0	(2044)	
Federal-Aid	60,014	4,634	4,043	12,751	18,668	15,392	8,569	0	0	55,380	0		
Special	1,903	1,866	101	24	6	4	3	0	0	37	0		
Other	0	0	0	0	0	0	0	0	0	0	0		

<u>aily Traffic (vehicles per</u>



EXPLANATION: The existing bridges, built in 1965, are nearing the end of their useful service lives and are rated in fair condition. There have been numerous deck patches placed to repair the deteriorating deck.

Serve Communities and Support the Economy

Promote Environmental Stewardship

PROJECT: 1-70.	, Eisenhower Memoria	l Highay
I INCOLOT.	, Liberinower weinen	ii i iigiiay

DESCRIPTION: Replacement of Bridge Nos. 2110203 and 21102014 on I-70 over St. Paul Road.

<u>PURPOSE & NEED SUMMARY STATEMENT:</u> The purpose of this project is to replace the deteriorated bridges to keep the roadway safe and open to traffic. Replacing the bridges before they become poor rated will prevent additional disruptions to this heavily traveled roadway.

SMART GROWTH STATUS:	Project Not Location	Specific X	Not Subject to PFA Law
Project Inside PFA Project Outside PFA PFA Status Yet to Be Det	ermined	Grandfathered Exception Will E Exception Gran	Be Required

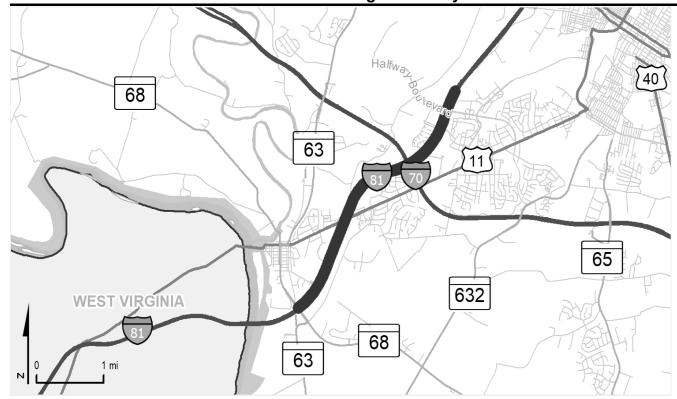
STATUS: Engineering underway. Construction anticipated to begin in FY 2025.

SIGNIFICANT CHANGE FROM FY 2024 - 29 CTP: New project added to the Construction Program.

1												-	
<u>POTENTIA</u>	AL FUNDING S	OURCE:		X SPECIAL		X FEDER	AL	GENERAL	OTHER			Classification:	
	TOTAL											STATE - Principal Arterial	
PHASE	ESTIMATED	EXPENDED	EXPENDED	CURRENT	BUDGET	PROJECTED CASH REQUIREMENTS				SIX	BALANCE	FEDERAL - Interstate	
	COST	THRU	IN	YEAR	YEAR	FOR PLANNING PURPOSES ONLY			YEAR	то	STATE SYSTEM: Primary		
	(\$000)	2024	2024	2025	2026	2027	2028	2029	2030	TOTAL	COMPLETE	Estimated Annual Average Daily Traffic (vehicles p	<u>er</u>
Planning	0	0	0	0	0	0	0	0	0	0	0	day)	
Engineering	1,818	1,398	616	420	0	0	0	0	0	420	0	CURRENT 42,100	
Right-of-way	0	0	0	0	0	0	0	0	0	0	0	(2024)	
Utilities	0	0	0	0	0	0	0	0	0	0	0		
Construction	18,000	0	0	1,440	10,680	5,880	0	0	0	18,000	0	PROJECTED 54,700	
Total	19,818	1,398	616	1,860	10,680	5,880	0	0	0	18,420	0	(2044)	
Federal-Aid	18,562	1,130	608	1,700	10,146	5,586	0	0	0	17,432	0		
Special	1,256	268	8	160	534	294	0	0	0	988	0		
Other	0	0	0	0	0	0	0	0	0	0	0		

Enhance Safety and Security

Deliver System Quality



X	Enhance Safety and Security Deliver System Quality
X	Deliver System Quality

Serve Communities and Support the Economy
Promote Environmental Stewardship

EXPLANATION: I-81 is a critical link in western Maryland, increasing capacity supports critical regional transportation needs.

PROJECT: I-81, Maryland Veterans Memorial Highway

<u>DESCRIPTION:</u> Project to upgrade and widen I-81 to a six-lane divided highway from MD 63/MD 68 to the CSX railroad bridges north of Halfway Boulevard (4.0 miles). Two noise barrier systems will be provided as part of the project.

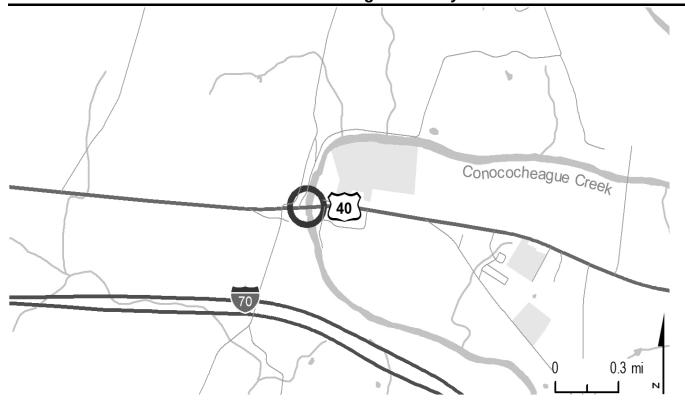
<u>PURPOSE & NEED SUMMARY STATEMENT:</u> I-81 corridor improvements improve mobility, accommodate a high truck volume, and provide capacity for planned development.

SN	IART GROWTH STATUS:	Project Not Locat	ion	Specific	Not Subject to PFA Law
X	Project Inside PFA			Grandfathere	d
	Project Outside PFA———			Exception Wil	l Be Required
	PFA Status Yet to Be Determ	ined		Exception Gra	anted

STATUS: Engineering underway for Phase 2. Phase 1 is open to service.

<u>SIGNIFICANT CHANGE FROM FY 2024 - 29 CTP:</u> Project was moved to the Construction Program from the Development & Evaluation Program. The cost increase of \$87.5 million is due to the restoration of funding to advance the project through construction.

POTENTIA	L FUNDING S	SOURCE:		X SPECIAL	-	X FEDER	AL	GENERAL	OTHER			Classification	<u>n:</u>
PHASE	TOTAL ESTIMATED COST	EXPENDED THRU	EXPENDED IN	CURRENT YEAR	BUDGET YEAR			H REQUIREN		SIX YEAR	BALANCE TO	STATE - Prin FEDERAL - In STATE SYSTI	terstate
	(\$000)	2024	2024	2025	2026	2027	2028	2029	2030	TOTAL	COMPLETE	Estimated An	nual Average Daily Traffic (vehicles per
Planning	0	0	0	0	0	0	0	0	0	0	0	<u>day)</u>	
Engineering	11,635	8,235	2,651	1,000	1,200	1,200	0	0	0	3,400	0	CURRENT	65,200 - 82,700
Right-of-way	879	0	0	0	879	0	0	0	0	879	0	(2024)	
Utilities	2,017	0	0	0	1,700	317	0	0	0	2,017	0		
Construction	84,614	0	0	0	0	1,000	20,000	20,000	20,000	61,000	23,614	PROJECTED	77,400 - 91,300
Total	99,145	8,235	2,651	1,000	3,779	2,517	20,000	20,000	20,000	67,296	23,614	(2044)	
Federal-Aid	85,096	3,930	2,621	950	2,698	2,265	18,000	18,000	18,000	59,913	21,253		
Special	14,049	4,305	29	50	1,081	252	2,000	2,000	2,000	7,383	2,361		
Other	0	0	0	0	0	0	0	0	0	0	0		



X	Enhance Safety and Security Deliver System Quality
X	Deliver System Quality

Serve Communities and Support the Economy
Promote Environmental Stewardship

EXPLANATION: The existing bridge, built in 1936, is rated in fair condition with numerous patches in the bridge deck and deteriorated concrete in portions of the supporting substructure. Rehabilitation of the bridge at this time will allow us to maintain the bridge in a state of good repair and continue to preserve one of 17 SHA Bridges identified for long-term preservation.

PROJECT: US 40, National Pike

DESCRIPTION: Rehabilitation of Bridge No. 2101200 over Conococheague Creek.

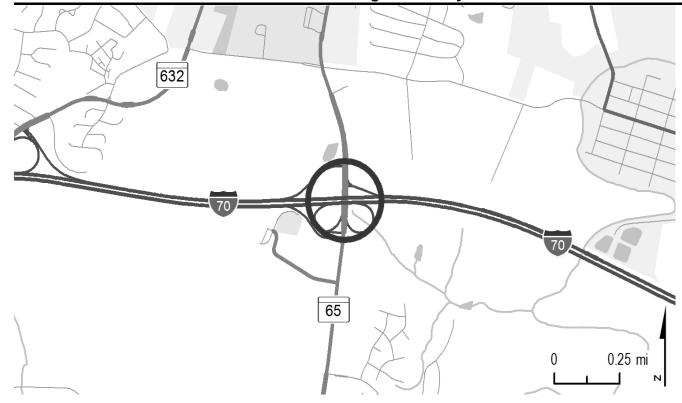
<u>PURPOSE & NEED SUMMARY STATEMENT:</u> The purpose of this project is to complete a major rehabilitation of the deteriorated portions of an existing historic bridge to keep the roadway safe and open to traffic. Rehabilitating the bridge before it becomes poor rated will prevent additional disruptions to this roadway.

SN	MART GROWTH STATUS: Project Not Loc	ation	n Specific Not Subject to PFA La
X	Project Inside PFA		Grandfathered
	Project Outside PFA———————	\dashv L	Exception Will Be Required
	PFA Status Yet to Be Determined		Exception Granted

STATUS: Construction anticipated to begin in FY 2025.

SIGNIFICANT CHANGE FROM FY 2024 - 29 CTP: New project added to the Construction Program.

POTENTIAL FUNDING SOURCE:				X SPECIAL		X FEDER	AL	GENERAL	OTHER			<u>Classification</u>	<u>n:</u>
	TOTAL											STATE - Mind	or Arterial
PHASE	ESTIMATED	EXPENDED	EXPENDED	CURRENT	BUDGET	PROJ	ECTED CAS	H REQUIREM	MENTS	SIX	BALANCE	FEDERAL - M	linor Arterial
	COST	THRU	IN	YEAR	YEAR	FOR	PLANNING	PURPOSES (ONLY	YEAR	то	STATE SYST	E <u>M:</u> Secondary
	(\$000)	2024	2024	2025	2026	2027	2028	2029	2030	TOTAL	COMPLETE	Estimated Ar	nnual Average Daily Traffic (vehicles per
Planning	0	0	0	0	0	0	0	0	0	0	0	<u>day)</u>	
Engineering	2,700	1,992	448	708	0	0	0	0	0	708	0	CURRENT	8,000
Right-of-way	44	32	32	12	0	0	0	0	0	12	0	(2024)	
Utilities	0	0	0	0	0	0	0	0	0	0	0		
Construction	19,681	0	0	1,547	7,297	9,492	1,345	0	0	19,681	0	PROJECTED	10,200
Total	22,425	2,024	480	2,267	7,297	9,492	1,345	0	0	20,401	0	(2044)	
Federal-Aid	17,413	1,423	442	1,867	5,683	7,392	1,048	0	0	15,990	0		
Special	5,012	601	38	400	1,614	2,100	297	0	0	4,411	0		
Other	0	0	0	0	0	0	0	0	0	0	0		



PROJECT: I-70 Eisenhower Memorial Highway

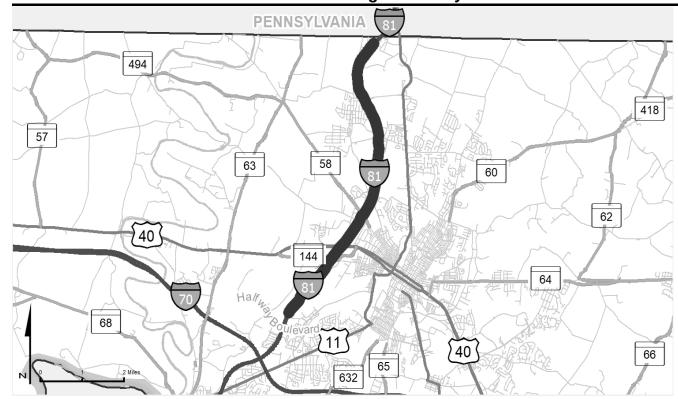
DESCRIPTION: Project to upgrade the I-70 interchange at MD 65 to improve safety traffic operations on I-70 and MD 65. Sidewalks and on-road bicycle lanes included along MD 65.

<u>PURPOSE & NEED SUMMARY STATEMENT:</u> MD 65 north and south of I-70 is a growing commercial center. This project will reduce congestion and support access to existing and planned development.

SMART GROWTH STATUS: Project Not Lo	cation Specific Not Subject to PFA Lav
X Project Inside PFA Project Outside PFA PFA Status Yet to Be Determined	Grandfathered Exception Will Be Required Exception Granted
STATUS: Project on hold.	

SIGNIFICANT CHANGE FROM FY 2024 - 29 CTP: None.

POTENTIAL FUNDING SOURCE:			X SPECIAL			FEDERAL GENERAL OTHER						Classification:		
	TOTAL											STATE - Prin	cipal Arterial	
PHASE	ESTIMATED	EXPENDED	EXPENDED	CURRENT	BUDGET	PROJ	ECTED CAS	H REQUIREN	IENTS	SIX	BALANCE	FEDERAL - In	terstate	
	COST	THRU	IN	YEAR	YEAR	FOR	PLANNING	PURPOSES (ONLY	YEAR	то	STATE SYSTI	E <u>M:</u> Primary	
	(\$000)	2024	2024	2025	2026	2027	2028	2029	2030	TOTAL	COMPLETE		nual Average Daily Traffic (vehicles per	
Planning	1,815	1,815	0	0	0	0	0	0	0	0	0	<u>day)</u>		
Engineering	0	0	0	0	0	0	0	0	0	0	0	CURRENT	65,800 (I-70)	
Right-of-way	0	0	0	0	0	0	0	0	0	0	0	(2024)	24,300 (MD 65)	
Utilities	0	0	0	0	0	0	0	0	0	0	0			
Construction	0	0	0	0	0	0	0	0	0	0	0	PROJECTED	87,600 (I-70)	
Total	1,815	1,815	0	0	0	0	0	0	0	0	0	(2044)	38,300 (MD 65)	
Federal-Aid	0	0	0	0	0	0	0	0	0	0	0			
Special	1,815	1,815	0	0	0	0	0	0	0	0	0			
Other	0	0	0	0	0	0	0	0	0	0	0			



PROJECT: I-81 Corridor - CSX Bridges to the PA County Line

<u>DESCRIPTION:</u> Project to upgrade and widen I-81 to a six-lane divided highway from the CSX railroad bridges north of Halfway Boulevard to the Pennsylvania State Line (7.2 miles). This project entails Phases 3 and 4 (7.2 miles) of a 4-phase project to improve I-81 from US 11 in West Virginia to the Pennsylvania State Line.

<u>PURPOSE & NEED SUMMARY STATEMENT:</u> The I-81 corridor improvements will improve safety and mobility, accommodate a high truck traffic volume, and provide capacity for planned development.

SMART GROWTH STATUS: Project Not Loca	tion Specific Not Subject to PFA Lav
X Project Inside PFA Project Outside PFA PFA Status Yet to Be Determined	Grandfathered Exception Will Be Required Exception Granted

STATUS: Project (Phases 3 and 4) is on hold. Phase 1 is open to service. Phase 2 (Washington County Line 5) funding has been fully restored through construction.

SIGNIFICANT CHANGE FROM FY 2024 - 29 CTP: None.

POTENTIAL FUNDING SOURCE:				X SPECIAL	-	X FEDER	AL	GENERAL	OTHER			<u>Classification</u>	<u>ı:</u>		
	TOTAL												STATE - Principal Arterial		
PHASE	ESTIMATED	EXPENDED	EXPENDED	CURRENT	BUDGET	PRO	JECTED CAS	H REQUIRE	MENTS	SIX	BALANCE	FEDERAL - In	terstate		
	COST	THRU	IN	YEAR	YEAR	FOR	PLANNING	PURPOSES (ONLY	YEAR	то	STATE SYSTI	<u>EM:</u> Primary		
	(\$000)	2024	2024	2025	2026	2027	2028	2029	2030	TOTAL	COMPLETE	Estimated An	nual Average Daily Traffic (vehicles per		
Planning	3,530	3,530	0	0	0	0	0	0	0	0	0	<u>day)</u>			
Engineering	0	0	0	0	0	0	0	0	0	0	0	CURRENT	51,000 - 75,700		
Right-of-way	0	0	0	0	0	0	0	0	0	0	0	(2024)			
Utilities	0	0	0	0	0	0	0	0	0	0	0				
Construction	0	0	0	0	0	0	0	0	0	0	0	PROJECTED	66,700 - 98,900		
Total	3,530	3,530	0	0	0	0	0	0	0	0	0	(2044)			
Federal-Aid	3,056	3,056	0	0	0	0	0	0	0	0	0				
Special	474	474	0	0	0	0	0	0	0	0	0				
Other	0	0	0	0	0	0	0	0	0	0	0				

MINOR PROJECTS PROGRAM

(Dollars in Thousands)

STATE HIGHWAY ADMINISTRATION - Washington County - LINE 9

PROJECT ID	ROUTE NUMBER	PROJECT NAME	TOTAL PROC		STATUS
Bridge Replace	ment/Rehabilitation				
WA0781	-	CLEANING AND PAINTING OF BRIDGES 2100300, 2103400, 2103600, 2107100, & 2109103	\$	2,309	Completed
WA2881	MD491	RAVEN ROCK ROAD - REPLACEMENT OF SMALL STRUCTURE 21073X0 OVER DRAINAGE DITCH	\$	583	Completed
WA4831	-	CLEANING AND PAINTING BRIDGES 2101900, 2102100, 2105000, 2108300, 2112603/04, 2112703/04, 2113103/04, AND 2114500	\$	3,166	Completed
WA8971	MD56	BIG POOL ROAD - REPLACEMENT OF SMALL STRUCTURE 21004X0 OVER TOMS RUN	\$	2,567	Completed
WA1582	US40	NATIONAL PIKE - BRIDGE DECK OVERLAY ON BRIDGE 2112303 AND 2112304 OVER I-70	\$	9,275	Under Construction
WA2631	US522	WARFORDSBURG ROAD - BRIDGE REHABILITATION OF BRIDGE 2109000 OVER I-70 EASTBOUND	\$	10,535	Under Construction
ommuter Action	on Improvements				
XB3701	-	RESURFACE RIDESHARE FACILITIES AT VARIOUS LOCATIONS IN WASHINGTON COUNTY	\$	634	Under Construction
ntersection Ca	pacity Improvements				
WA4481	MD64	NORTH CLEVELAND AVENUE - GEOMETRIC IMPROVEMENTS AT EASTERN BOULEVARD	\$	3,249	Under Construction
esurface/Reha	<u>abilitate</u>				
XY8211	-	RESURFACING ROADWAY PAVEMENTS AT VARIOUS LOCATIONS IN EASTERN WASHINGTON COUNTY	\$	5,641	Completed
XY8212	-	RESURFACING ROADWAY PAVEMENTS AT VARIOUS LOCATIONS IN WESTERN WASHINGTON COUNTY	\$	6,412	Completed
WA4971	MD144	MAIN STREET - SAFETY AND RESURFACING IMPROVEMENTS FROM OLD ROUTE 40 TO I-70	\$	1,490	Under Construction
XY249J	-	SURFACE TREATMENT ON VARIOUS ROADWAYS IN WASHINGTON COUNTY	\$	3,619	Under Construction
XY250Q	-	PAVEMENT MARKING AT VARIOUS LOCATIONS IN WASHINGTON COUNTY	\$	1,644	Under Construction
XY9211	-	RESURFACING ROADWAY PAVEMENTS AT VARIOUS LOCATIONS IN EASTERN WASHINGTON COUNTY	\$	7,147	Under Construction
XY9212	-	RESURFACING ROADWAY PAVEMENTS AT VARIOUS LOCATIONS IN WESTERN WASHINGTON COUNTY	\$	8,355	Under Construction

MINOR PROJECTS PROGRAM

(Dollars in Thousands)

STATE HIGHWAY ADMINISTRATION - Washington County - LINE 9

PROJECT ID	ROUTE NUMBER	PROJECT NAME	TOTAL PROGRAMMED COST		STATUS
Safety/Spot Imp	<u>rovement</u>				
WA9342	IS68	NATIONAL FREEWAY - SLOPE PROTECTION FROM EAST OF MOUNTAIN ROAD TO THE SIDELING HILL REST AREA	\$	4,678	Under Construction
<u>Sidewalks</u>					
WA 4791	US40	DUAL HIGHWAY - SIDEWALK IMPROVEMENTS FROM EASTERN BOULEVARD TO ALL STAR COURT	\$	5,006	Under Construction
Transportation Alternatives Program					
WA0611	-	CITY PARK TRAIN HUB LOCOMOTIVE REFURBISHMENT AND PAVILION REPLACEMENT	\$	632	Design Underway
WA0871	-	BICYCLE AND PEDESTRIAN ROUTE - MARSH RUN MULTI-USE TRAIL	\$	200	Design Underway
WA5711	-	TOWN OF BOONSBORO SAFE ROUTE TO SCHOOL COMPLEX – ORCHARD DRIVE, FORD AVENUE, AND CENTER STREET	\$	752	Design Underway
WA5741	-	TOWN OF WILLIAMSPORT SAFE ROUTE TO SCHOOL – EAST SUNSET AVENUE, SOUTH ARTIZAN STREET, AND SOUTH CLIFTON DRIVE	\$	387	Design Underway
WANEW6	-	SOUTH POTOMAC STREET AND BALTIMORE STREET INTERSECTION IMPROVEMENTS - SAFE ROUTE TO SCHOOL	\$	555	Design Underway
WANEW5	-	BYRON BRIDGE ACCESS IMPROVEMENT	\$	2,414	FY 2025